

Appendix 3: Potential sites - yield summary table 2014

		Area (ha)	2014-19	2019-24	2024-26	2026+	Final Suggested Yield
Land east of Shaw Lane	Albrighton	3.96	50	50			100
Land west of Ash Parva	Ash Parva	1.10	8				8
Land to the west of Shrewsbury Road	Baschurch	2.63	30				30
Land to the rear of Medley Vale	Baschurch	1.21	25				25
Land off Station Rd	Baschurch	2.25	40				40
Schoolhouse Lane	Bishops Castle	1.91	20	20			40
Land off Shrewsbury Road	Bomere Heath	5.76	30				30
Bridgnorth Livestock Market	Bridgnorth	6.77	57	43			100
Land adjacent to Racecourse Farm	Bridgnorth	12.73		190	110		300
Land adjacent to Racecourse Farm	Bridgnorth	5.13	57	43			100
Land at the Coal/ Timber Yard (extended site)	Bucknell	5.95	45	25			70
Land to rear of Camlad Cottages	Chirbury	1.38	10	20			30
B4368 east of Clun	Clun	1.56	58				58
New House Farm Tenbury Road	Cleobury Mortimer	0.58	7				7
Land west of Cockshutt off Shrewsbury Road	Cockshutt	9.20	10				10
	Land west of Ash Parva Land to the west of Shrewsbury Road Land to the rear of Medley Vale Land off Station Rd Schoolhouse Lane Land off Shrewsbury Road Bridgnorth Livestock Market Land adjacent to Racecourse Farm Land adjacent to Racecourse Farm Land at the Coal/ Timber Yard (extended site) Land to rear of Camlad Cottages B4368 east of Clun New House Farm Tenbury Road Land west of Cockshutt off	Land west of Ash ParvaAsh ParvaLand to the west of Shrewsbury RoadBaschurchLand to the rear of Medley ValeBaschurchLand off Station RdBaschurchSchoolhouse LaneBishops CastleLand off Shrewsbury RoadBomere HeathBridgnorth Livestock MarketBridgnorthLand adjacent to Racecourse FarmBridgnorthLand adjacent to Racecourse FarmBridgnorthLand at the Coal/Timber Yard (extended site)BucknellLand to rear of Camlad CottagesChirburyB4368 east of ClunClunNew House Farm Tenbury RoadCleobury MortimerLand west of Cockshutt offCockshutt	Land west of Ash ParvaAsh Parva1.10Land to the west of Shrewsbury RoadBaschurch2.63Land to the rear of Medley ValeBaschurch1.21Land off Station RdBaschurch2.25Schoolhouse LaneBishops Castle1.91Land off Shrewsbury RoadBomere Heath5.76Bridgnorth Livestock MarketBridgnorth6.77Land adjacent to Racecourse FarmBridgnorth12.73Land adjacent to Racecourse FarmBridgnorth5.13Land at the Coal/Timber Yard CottagesBucknell5.95Land to rear of Camlad CottagesClun1.38B4368 east of ClunClun1.56New House Farm Tenbury RoadCleobury Mortimer Cockshutt0.58	Land west of Ash ParvaAsh Parva1.108Land to the west of Shrewsbury RoadBaschurch2.6330Land to the rear of Medley ValeBaschurch1.2125Land off Station RdBaschurch2.2540Schoolhouse LaneBishops Castle1.9120Land off Shrewsbury RoadBomere Heath5.7630Bridgnorth Livestock MarketBridgnorth6.7757Land adjacent to Racecourse FarmBridgnorth12.7357Land at the Coal/ Timber Yard (extended site)Bucknell5.9545Land to rear of Camlad CottagesChirbury1.3810Ad368 east of ClunClun1.5658New House Farm Tenbury RoadCleobury Mortimer Road0.587	Land west of Ash ParvaAsh Parva1.108Land to the west of Shrewsbury RoadBaschurch2.6330Land to the rear of Medley ValeBaschurch1.2125Land off Station RdBaschurch2.2540Land off Station RdBaschurch2.2540Land off Station RdBaschurch1.912020Land off Shrewsbury RoadBomere Heath5.76300Bridgnorth Livestock MarketBridgnorth6.775743Land adjacent to Racecourse FarmBridgnorth5.135743Land adjacent to Racecourse FarmBridgnorth5.954525Land the Coal/ Timber Yard (extended site)Chirbury1.381020Land to rear of Camlad CottagesCleubury Mortimer O.5858710Land west of CockshuttCockshutt0.58710	Land west of Ash ParvaAsh Parva1.108Land to the west of Shrewsbury RoadBaschurch2.6330Land to the rear of Medley ValeBaschurch1.2125Land off Station RdBaschurch2.2540Land off Shrewsbury RoadBomere Heath5.7630Schoolhouse LaneBishops Castle1.912020Bridgnorth Livestock MarketBridgnorth6.775743Land adjacent to Racecourse FarmBridgnorth5.135743Land the Coal/ Timber Yard (extended site)Bucknell5.954525Land to rear of Camlad CottagesClun1.565820New House Farm Tenbury RoadCleobury Mortimer Road0.58710	Land west of Ash ParvaAsh Parva1.108Land to the west of Shrewsbury RoadBaschurch2.6330Land to the rear of Medley ValeBaschurch2.6330Land off Station RdBaschurch2.2540Land off Station RdBishops Castle1.912020Schoolhouse LaneBishops Castle1.912020Land off Shrewsbury RoadBomere Heath5.7630BridgnorthBridgnorth6.775743Land adjacent to Racecourse FarmBridgnorth12.73190110Land adjacent to Racecourse FarmBridgnorth5.954525Land at the Coal/ Timber Yard (extended site)Clun1.5658 </td




CO005sd	Cockshutt House farm	Cockshutt	0.10	2			2
CO018	Land at Chapel House Farm	Cockshutt	0.39	5			5
CO023sd	Land to South of Kenwick Rd	Cockshutt	0.37	3			3
CON005	Land opp. Pyepit, Condover	Condover	0.20	5			5
CON006	Land south, The Lawns, Condover	Condover	0.32		5		5
CRAV002	Watling Street	Craven Arms	1.09	25			25
CRAV003	Land north of Greenfield Road, Craven Arms	Craven Arms	6.64	90	94		184
CRAV004	Land at Watling Street/Clun Road, Craven Arms	Craven Arms	1.30		35		35
CRAV010	Roman Downs, Craven Arms	Craven Arms	1.38		25		25
CRAV024	Land off Clun road adj. Alexander Park	Craven Arms	0.75		25		25
CSTR018	School playing field, Shrewsbury Road	Church Stretton	3.38		45		45
CSTR019	Battlefield to rear of Oaks Road/Alison Road	Church Stretton	1.88	52			52
DOR004	Land off Forge Way, Dorrington SABC581	Dorrington	1.03	15			15
DOR017	Land adj. The Old Vicarage	Dorrington	1.16		15		15
DUDH006sd	Ravenscroft Haulage Site	Dudleston Heath	1.39		20		20
ELL003	Land south of Ellesmere	Ellesmere	30.89	40	125	85	250
GOB012	Land between A5 and Shrewsbury railway line	Gobowen	5.49		90		90
HAN011	Land adj. to Cruckmeole Farm	Hanwood	3.98	20			20
	l	l	I	1	1		1




HIN002	Land at Hinstock (Newport Road)	Hinstock	0.56		8		8
HIN009	Land at Bearcroft	Hinstock	2.25	30			30
KK001	Land north of Lower House Farm	Knockin	1.95	15			15
KLT001sd	Little Stocks Close	Kinlet	1.58	8	12		20
KNY001	Land adjacent Kinnerley Primary School	Kinnerley	0.80	12			12
KNY002	Land west of School Road	Kinnerley	2.02	12			12
LLAN001	Former Railway Land, Station Road	Llanymynech	2.28		32		32
LLAN009	Land north of playing fields	Llanymynech	1.19	35			35
LUD017sd	Land at Rocks Green	Ludlow	11.28	114	86		200
LUD034	Land east of Rural Enterprise Centre	Ludlow	6.86	80			80
LYD007	Land south of Telephone Exchange	Lydbury North	0.25	8			8
LYD008	Land north of Telephone Exchange	Lydbury North	0.16	5			5
LYD009	Former Garage site	Lydbury North	0.08	2			2
LYD011	Adjacent to Church Close	Lydbury North	0.22	5			5
MBK001	Land at Greenfields Farm	Maesbrook	0.26		4		4
MBK009	Land adj. to The Smithy	Maesbrook	0.79		5		5
MD030	Land off Rush Lane Market Drayton	Market Drayton	16.60	100	195	29	324
MIN007	Land off Callow Lane	Minsterley	2.86	26			26
MIN015	Land at Hall Farm	Minsterley	17.56	8			8



MYT001sd	Land at Mytton Mill	Mytton Mill-Forton Heath	4.84	5			5
NESS004	Land adjacent to the Old Three Pigeons Inn	Nesscliffe	3.67	15			15
ONBY003	Land at Onibury Farm	Onibury	0.35	8			8
OSW002	Land off Gobowen Road, north of Jasmine Gardens	Oswestry				36	36
OSW003	Oldport Farm, Gobowen Road	Oswestry				23	23
OSW004	Land off Whittington Road	Oswestry	17.20		117		117
OSW030	Land at The Cottams, Morda Road	Oswestry	2.31	65			65
OSW034	Land south of The Cemetery (site A)	Oswestry	1.97		30		30
OSW035	Land south of The Cemetery (site B)	Oswestry	2.30		40		40
OSW045	Land off Victoria Fields	Oswestry	0.62		10		10
PARK001	Land at Artillery/Larkhill/Park Crescent	Park Hall	1.19		20		20
PBY018	Land at Hall Bank, Pontesbury.	Pontesbury	1.32		15		15
PBY019	Land surrounding Mount Pleasant	Pontesbury	4.77	26			26
PBY029	Land at Hall Bank	Pontesbury	3.80	45			45
PH004sd	Former Witch Ball Hotel site	Prees Heath	0.28		5		5
PRE002	Land adjoining Arnwyn	Prees	1.53	15			15
PRE008	Prees Hall Farm	Prees	5.99	20	20		40
		1		l		1	· · · · · · · · · · · · · · · · · · ·



PRE011	Land behind Tarragon Cottage/Walford House	Prees	0.65	5			5
PRE012	Land to the north Prees industrial estate	Prees	0.65	5			5
SHAW004	Land to the rear of Brickyard Farm, Poynton Road	Shawbury	13.03	50			50
SHI004b	Land between Lawton Road and Stanton Road	Shifnal	9.87	89			89
SHI006	North east of A464	Shifnal	18.93	114	136		250
SHREW001	Land North of London Road	Shrewsbury	24.46	9	15	24	48
SHREW016a	Land at Hillside Drive	Shrewsbury	2.04	20			20
SHREW16b	Westside	Shrewsbury	63.52	5			5
SHREW027	East of London Road	Shrewsbury	35.82	199	285	66	550
SHREW035	Land off Holyhead Road	Shrewsbury	3.25				0
SHREW095 (SUE)	Land West of Battlefield Road	Shrewsbury	5.85				0
SHREW115	Land at Battlefield Garage, Shrewsbury.	Shrewsbury	0.40	10			10
SHREW212	Land off Longden Road and Mousecroft Lane	Shrewsbury	6.80	152	23		175
STM029	Land at Rhos-y-llan Farm	St Martins	3.86	40	40		80
STOK003 sth002	Land at The Club Dutton Close	Stoke Heath	0.00		25		25
TET001	Land South of Cairndale	Tetchill	0.59		10		10
TIL002	North of Christ Church	Tilstock	0.89		13		13



Totals				2412	2392	524	59	5387
WRN016	Land at the Sawmills	Weston Rhyn	2.86	10	10			20
WRN010	Land south of Brookfields and Aspen Grange	Weston Rhyn	2.94	10	15			25
WHIT051sd	Land North of Waymills	Whitchurch	3.14	30	30			60
WHIT046	Land at Mount Farm	Whitchurch	7.22	80	20			100
WHIT009	Tilstock Road	Whitchurch	28.42	90	200	210		500
WGN021	Land adj. to Big House & Leefields	Whittington	4.37	20	30			50
WGN005	Land to South East of School	Whittington	0.60	8				8
WGN004	Land to the rear of Hershell House	Whittington	0.29	2				2
WGN001	Land adjacent to Oaklands Drive	Whittington	1.27	20				20
WFTN002	Land Adj. St Andrews Church	Welsh Frankton	1.89		15			15
WEM012	Land at Tilley	Wem	1.25	25				25
WEM003a	Land off Pyms Road	Wem	8.69	50	50			100
TIL008sd	Land adj. to Russell House	Tilstock	0.58	6	6			12