

Figure 5.4: Allotment Access in Broseley

Settlement

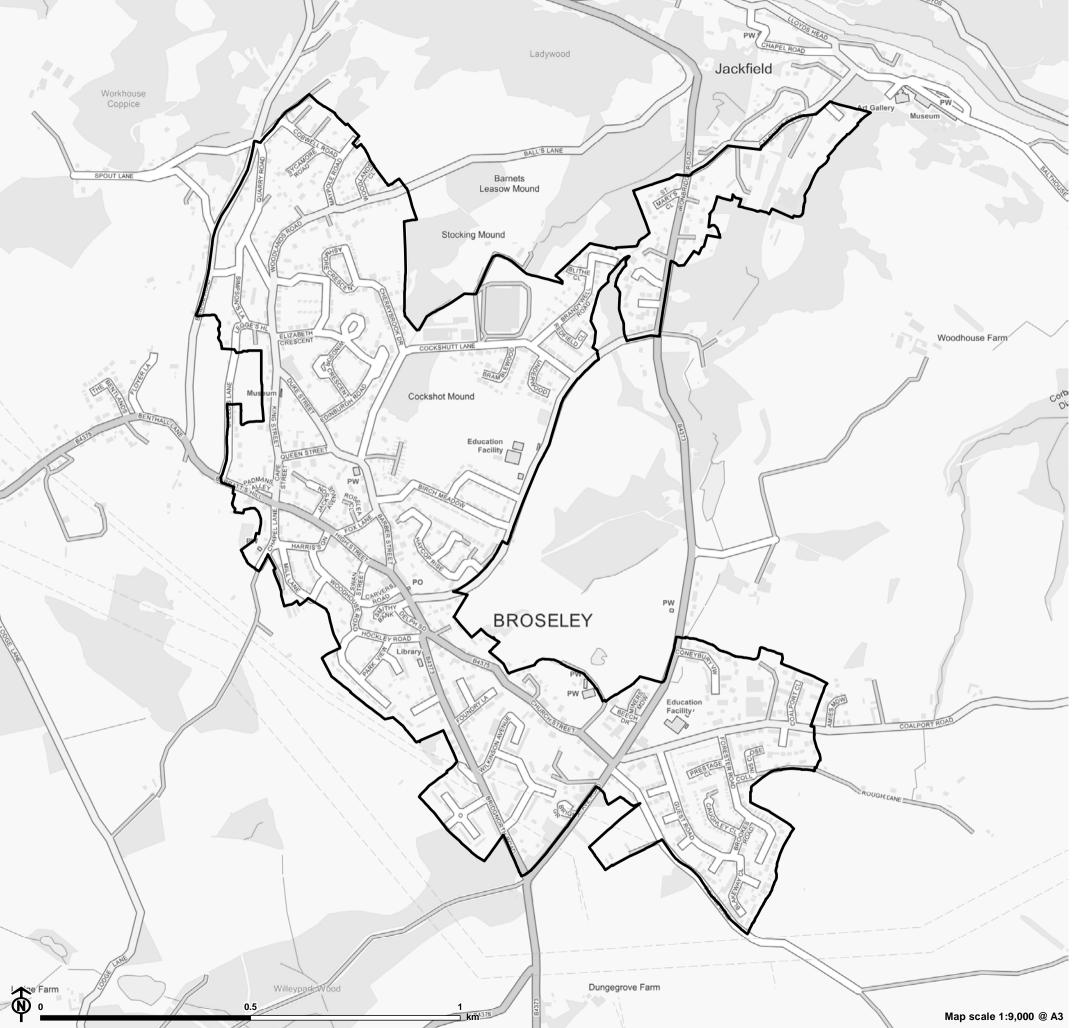




Figure 5.5: Allotment Access in Church Stretton

Settlement
Open space typology
Allotments
1.2km access buffer
Limited access: members or tenants only

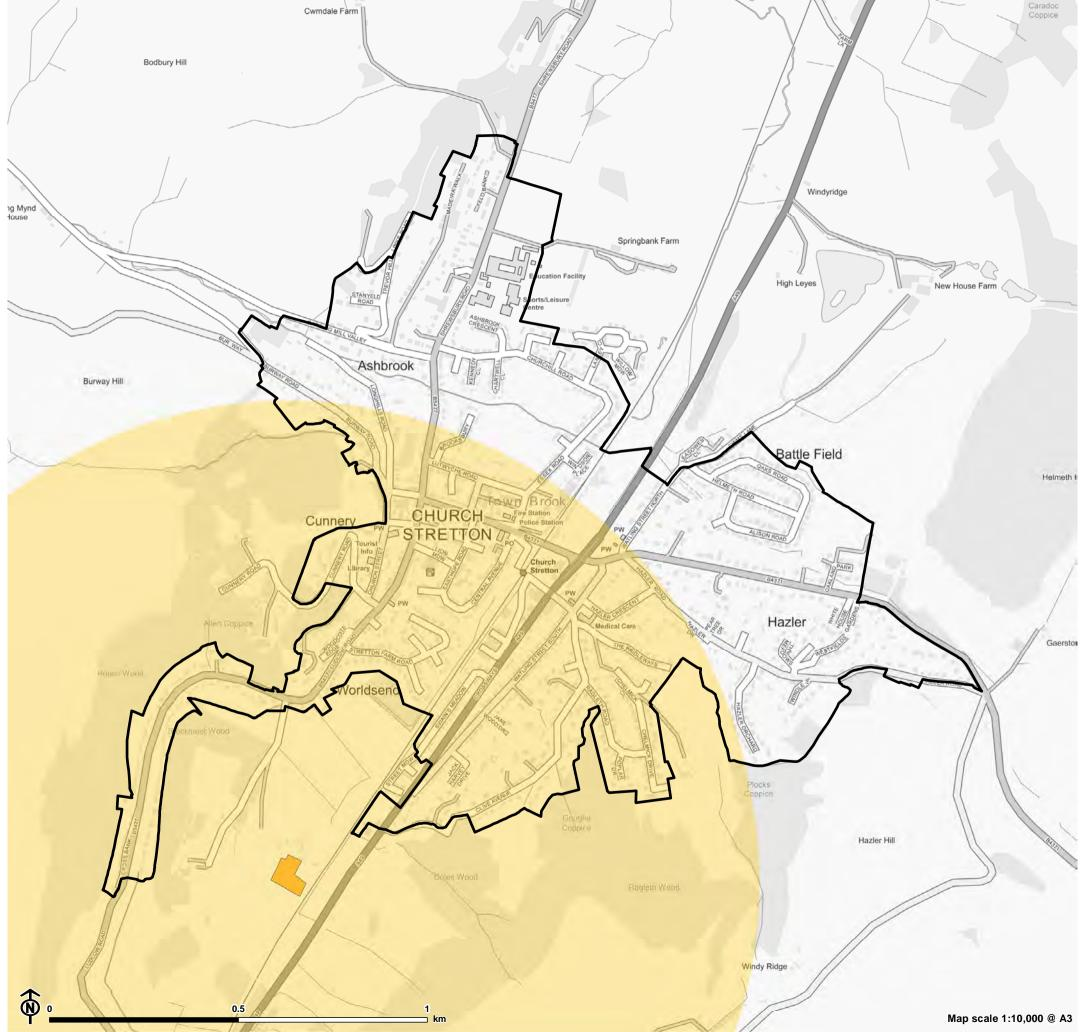




Figure 5.6: Allotment Access in Cleobury Mortimer

Settlement Open space typology Allotments

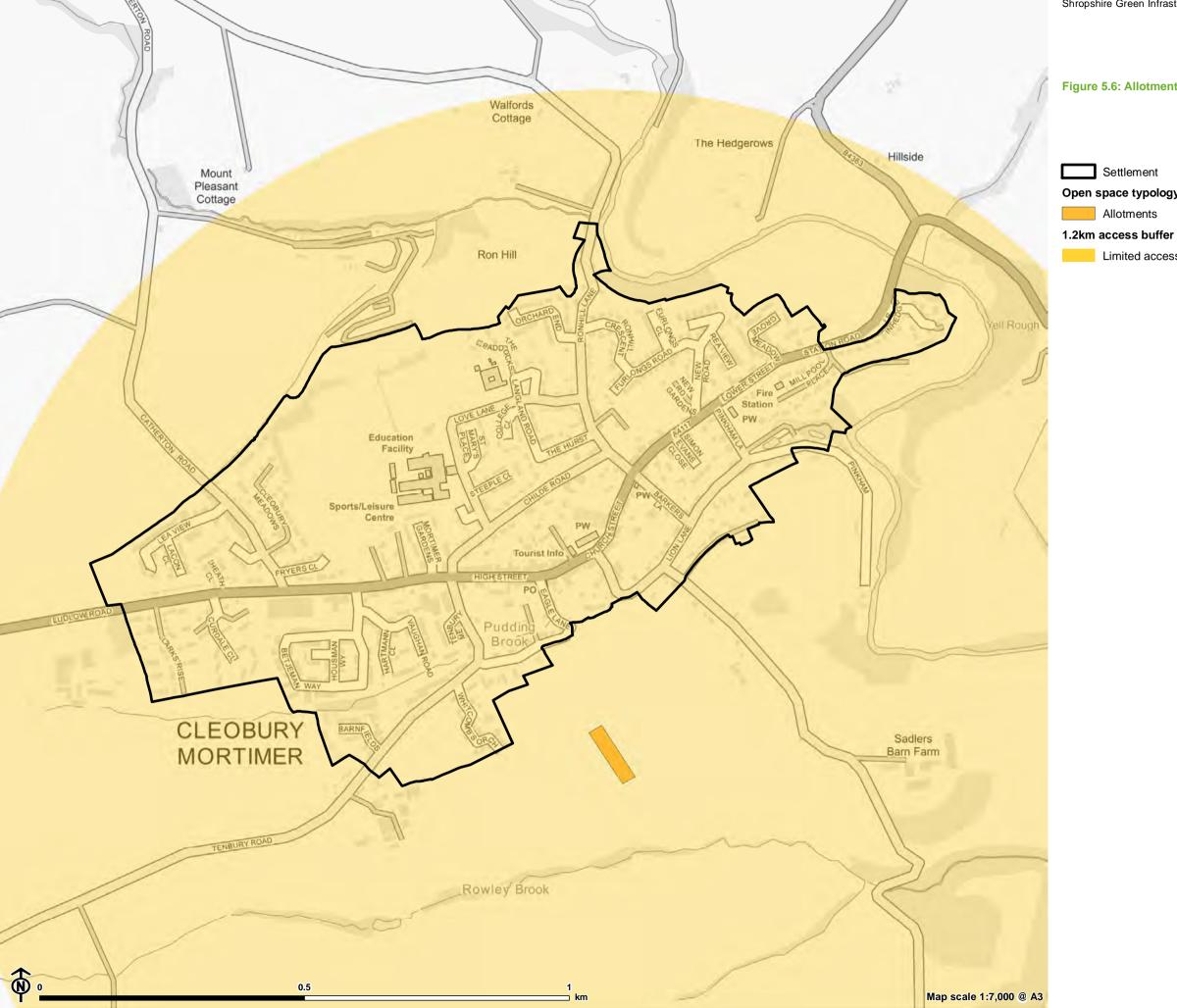




Figure 5.7: Allotment Access in Clive Barracks at Tern Hill

Settlement 1.2km access buffer Limited access: members or tenants only

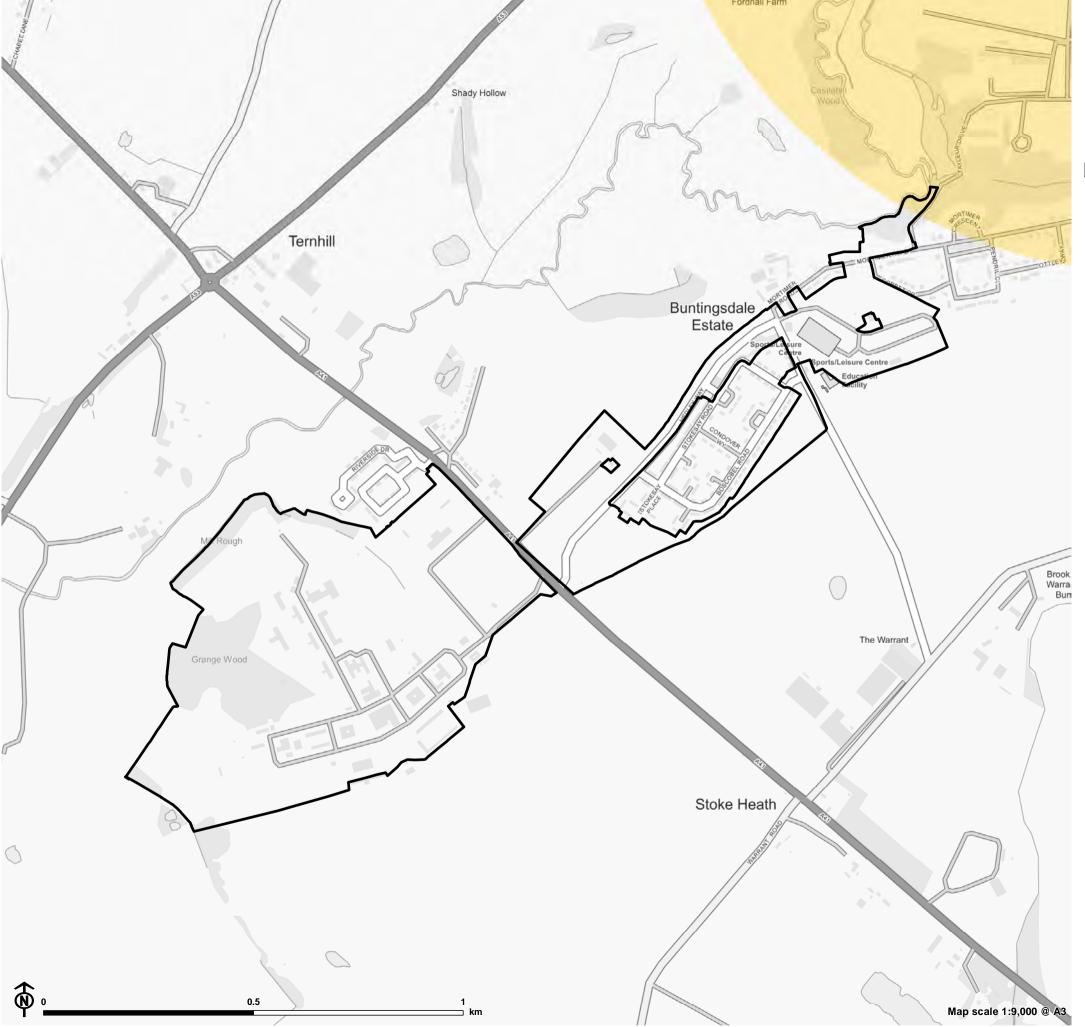




Figure 5.8: Allotment Access in Craven Arms

Settlement

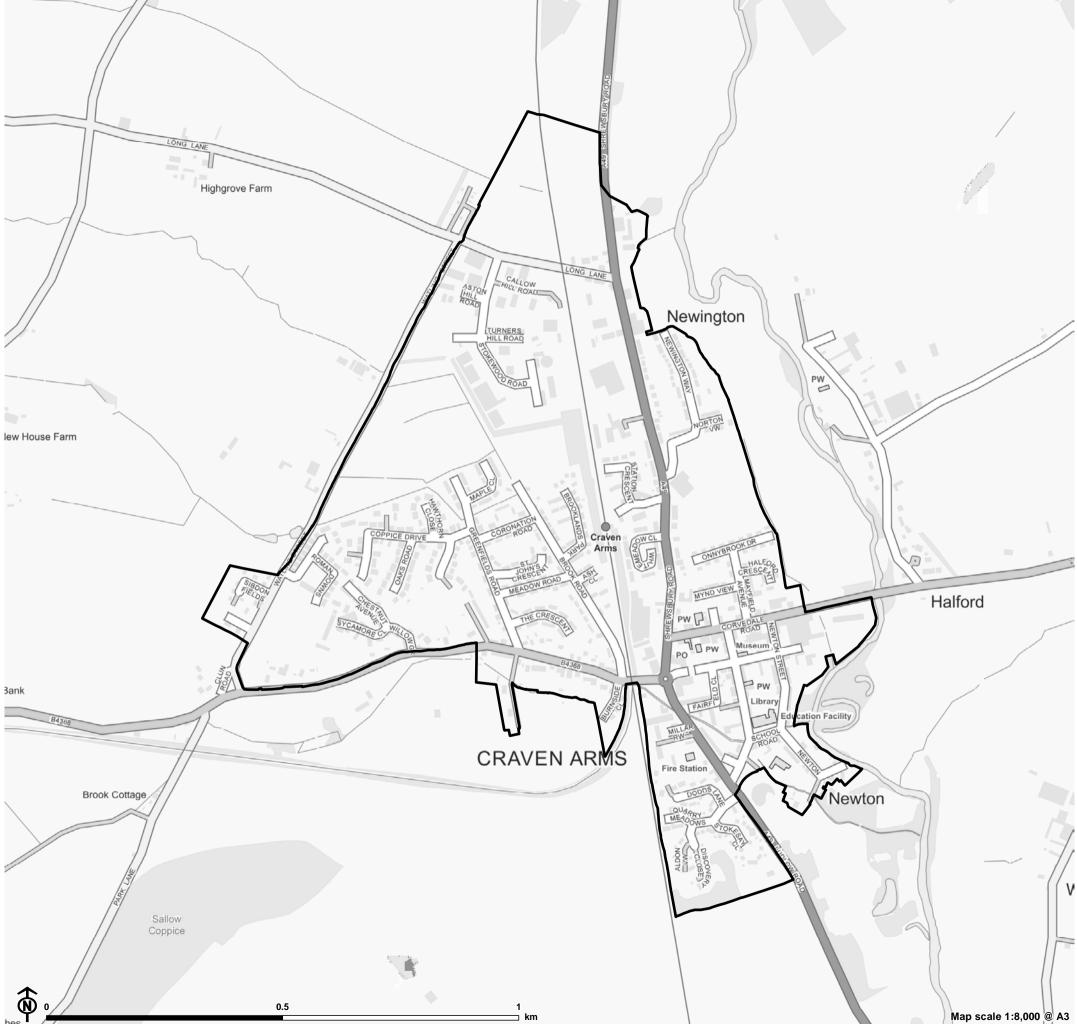
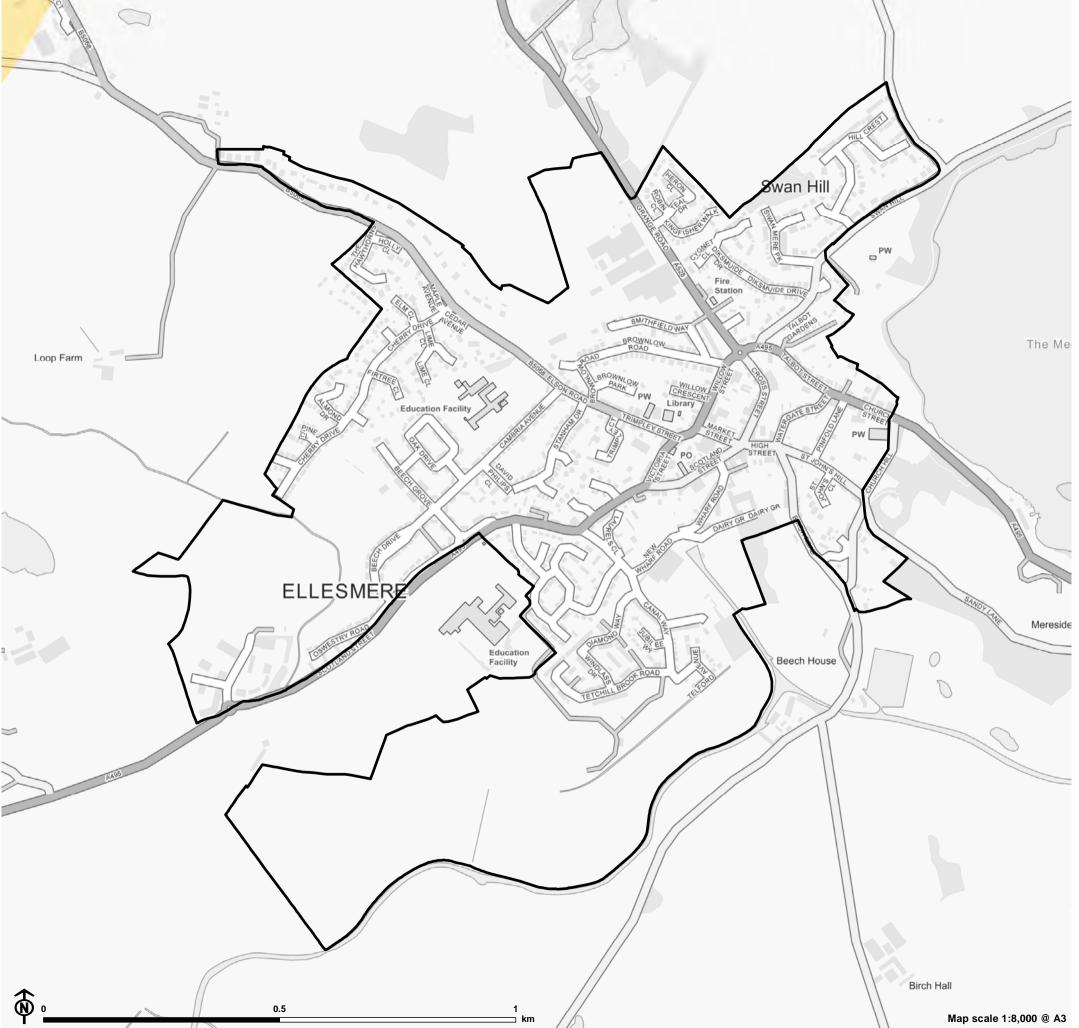




Figure 5.9: Allotment Access in Ellesmere

Settlement 1.2km access buffer Limited access: members or tenants only







Settlement
Open space typology
Allotments
1.2km access buffer

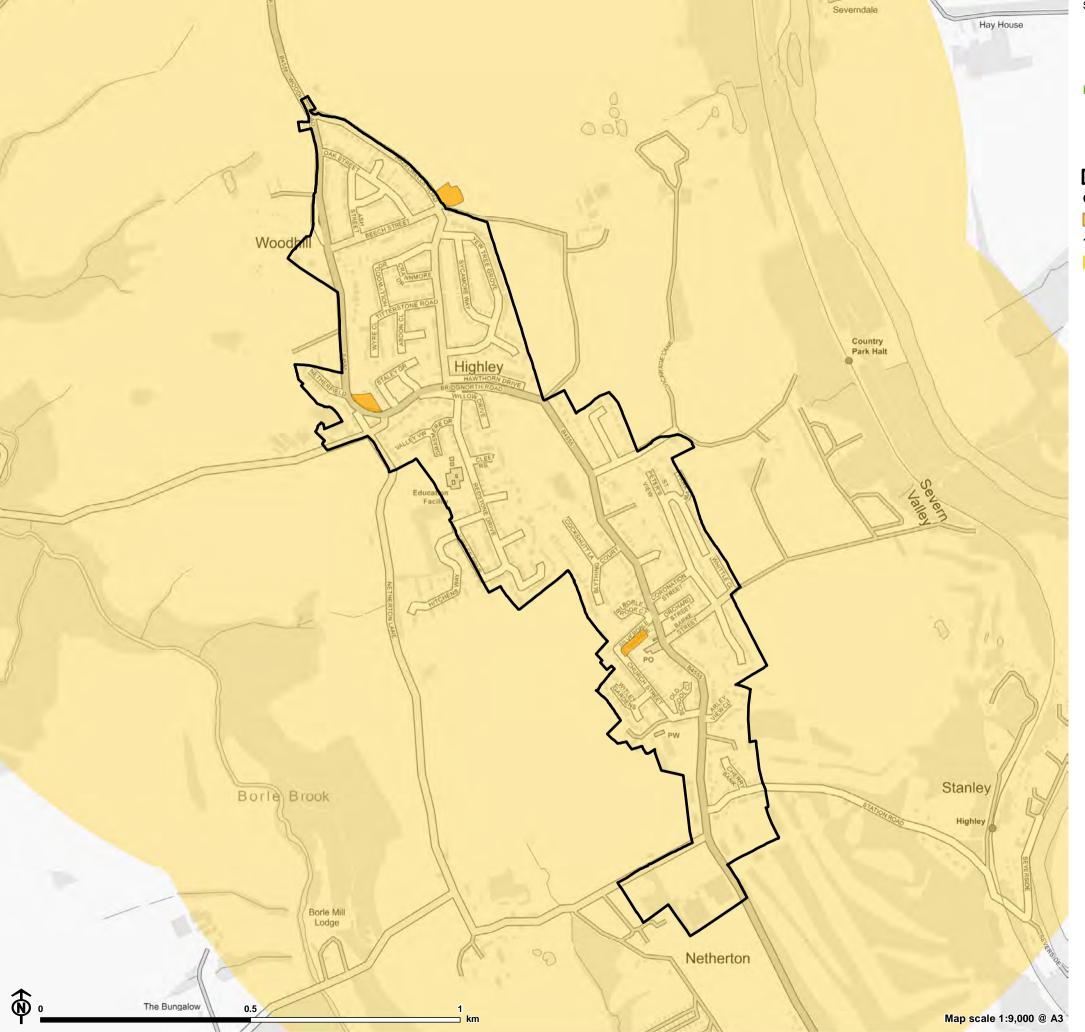




Figure 5.11: Allotment Access in Ironbridge Power Station

Settlement

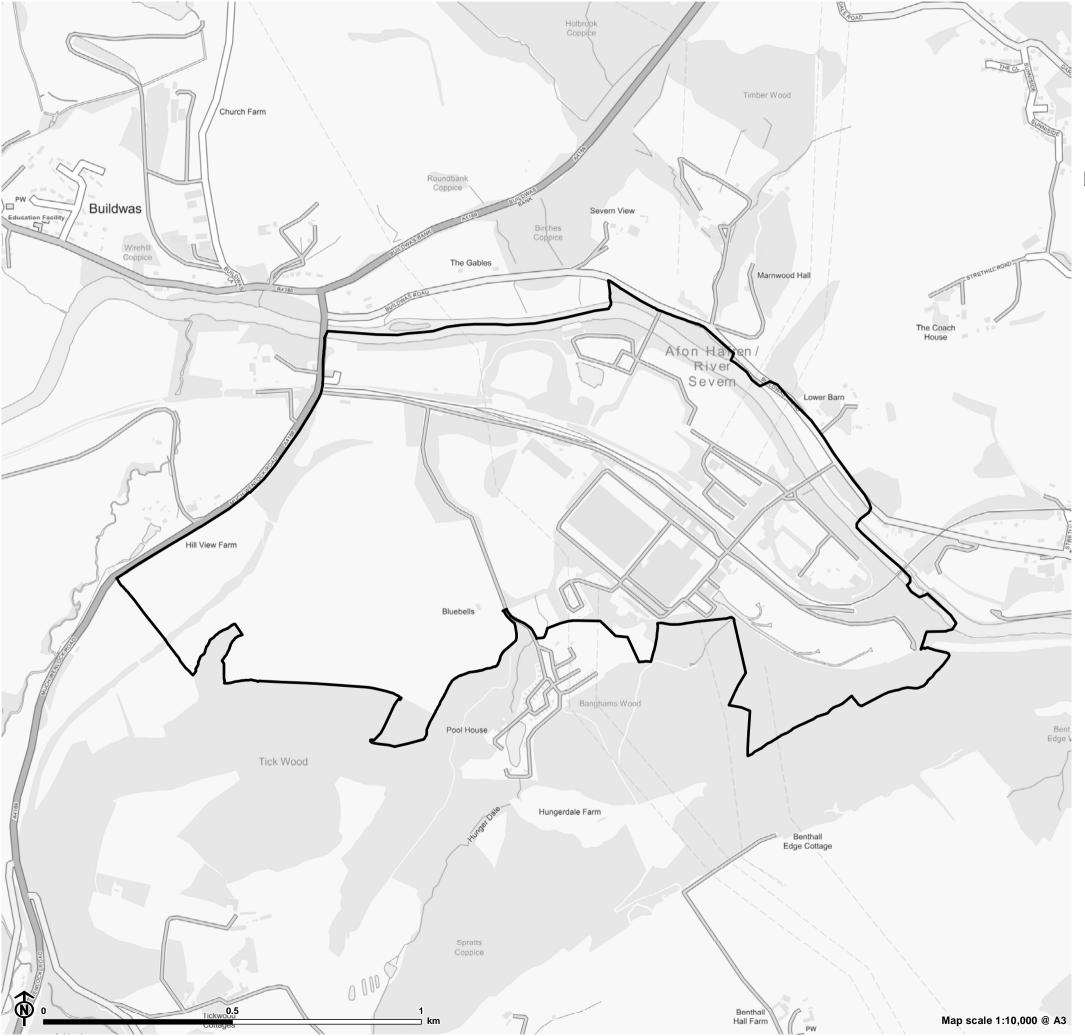
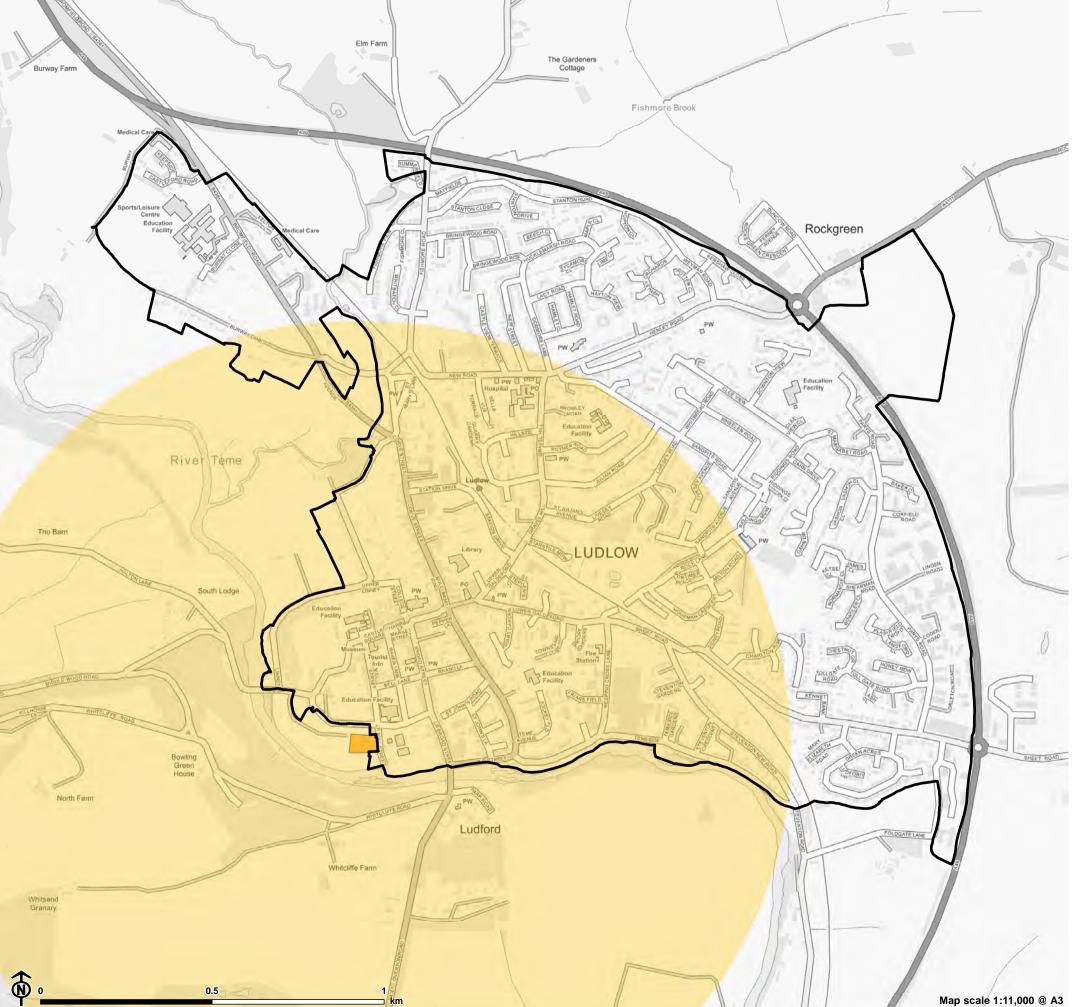




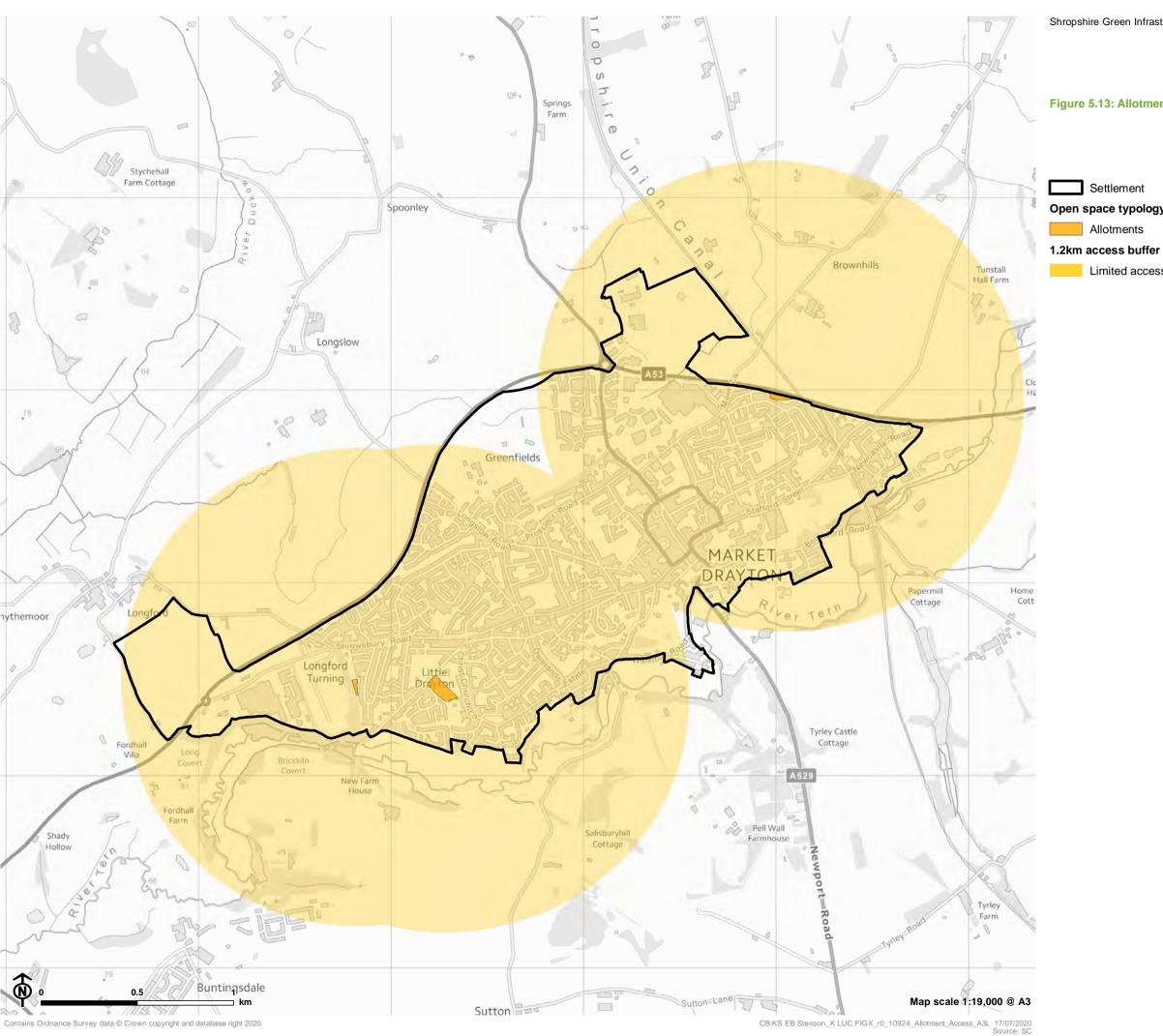
Figure 5.12: Allotment Access in Ludlow



Allotments

Settlement

1.2km access buffer



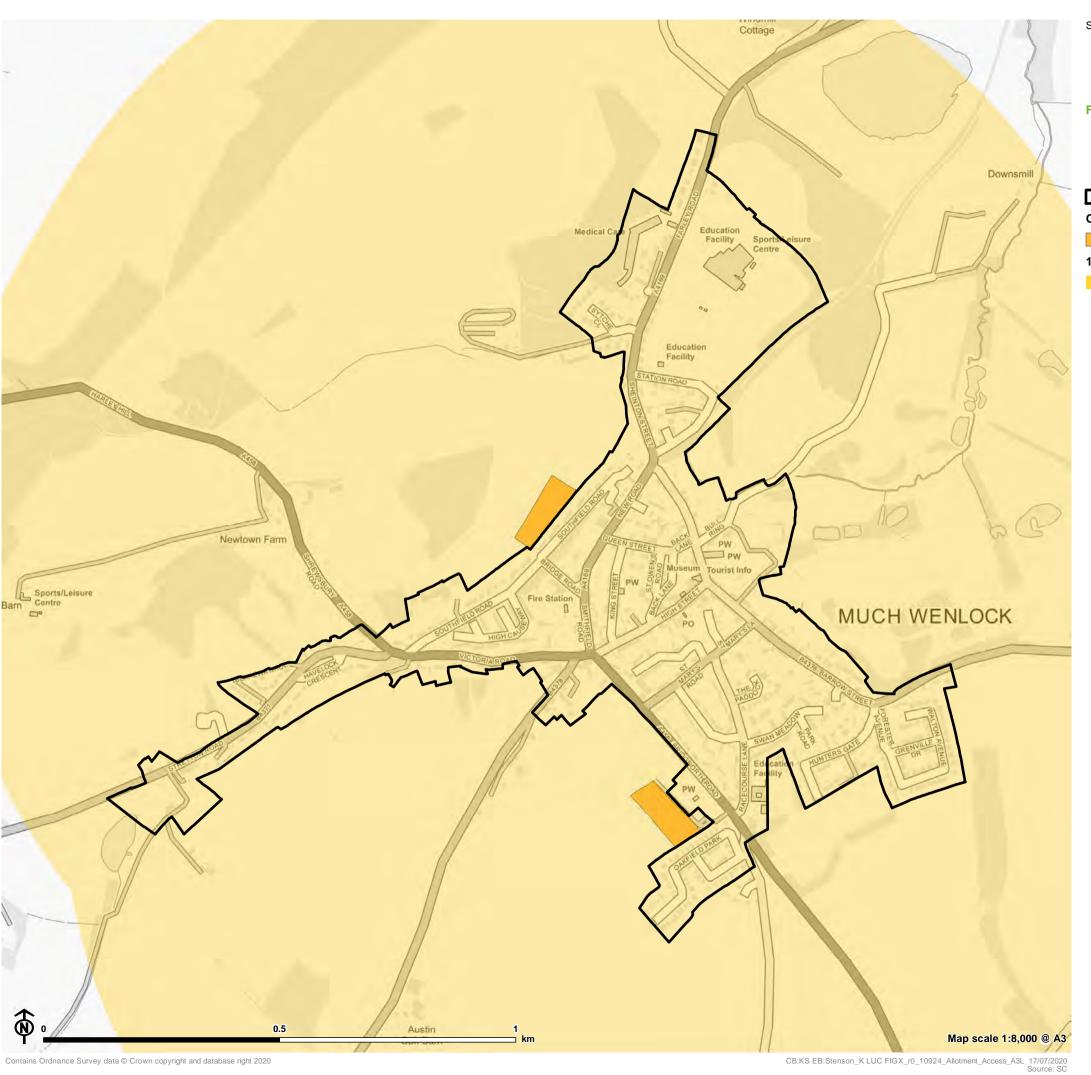
Shropshire Green Infrastructure Strategy



Figure 5.13: Allotment Access in Market Drayton

Settlement Open space typology

Allotments



Shropshire Green Infrastructure Strategy



Figure 5.14: Allotment Access in Much Wenlock

Settlement

Open space typology

Allotments

1.2km access buffer

00

dry Cottage

Coed y Go

153

Contains Ordnance Survey data © Crown copyright and database right 2020

0.5

Morda

Map scale 1:15,000 @ A3

Buckley

Mile End Golf Course



Figure 5.16: Allotment Access in RAF Cosford

Settlement Open space typology Allotments 1.2km access buffer Limited access: members or tenants only

Map scale 1:12,000 @ A3