

Figure 3.6: Local Open Space Access in Cleobury Mortimer

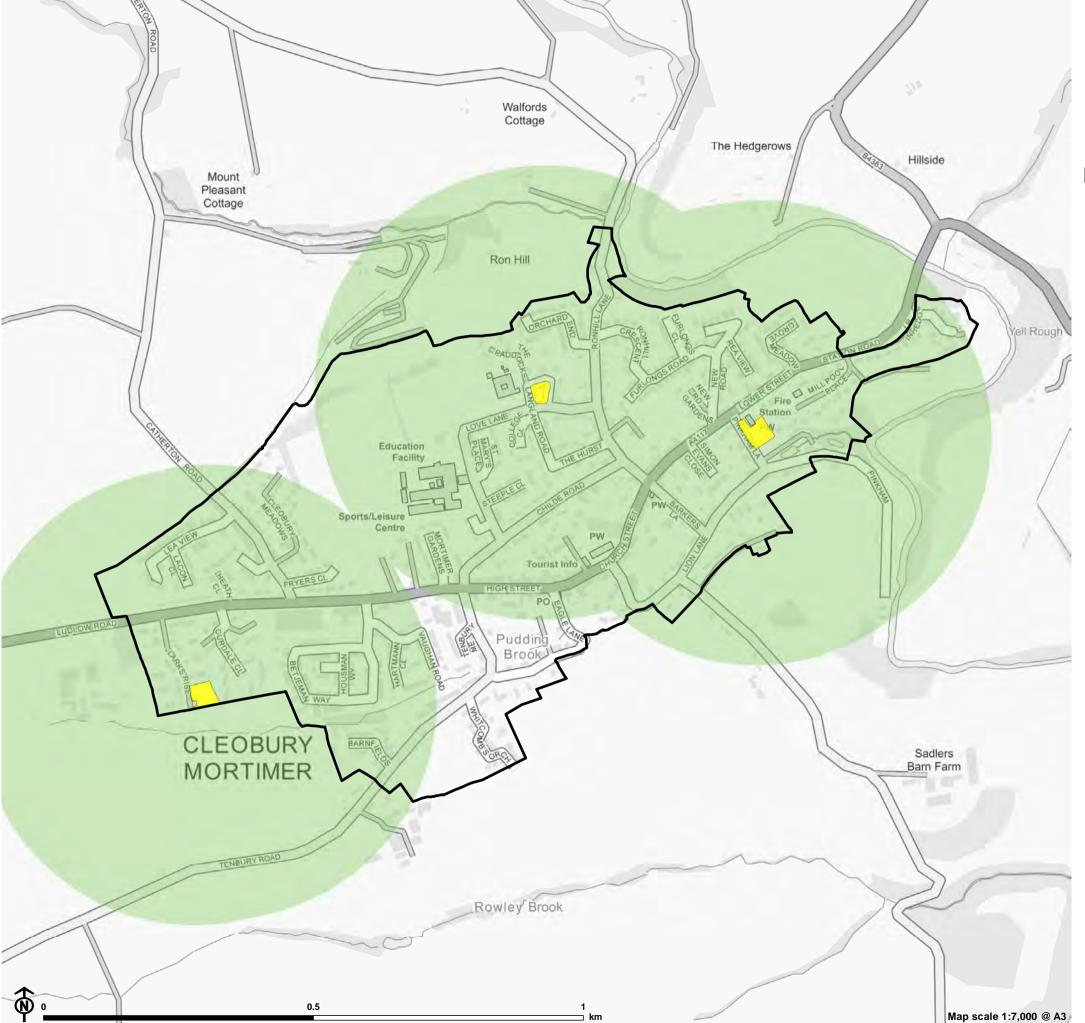
Settlement

Open space typology

Amenity Green Space

400m access buffer

Freely accessible to public



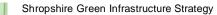




Figure 3.7: Local Open Space Access in Clive Barracks at Tern Hill

Settlement

400m access buffer

Freely accessible to public

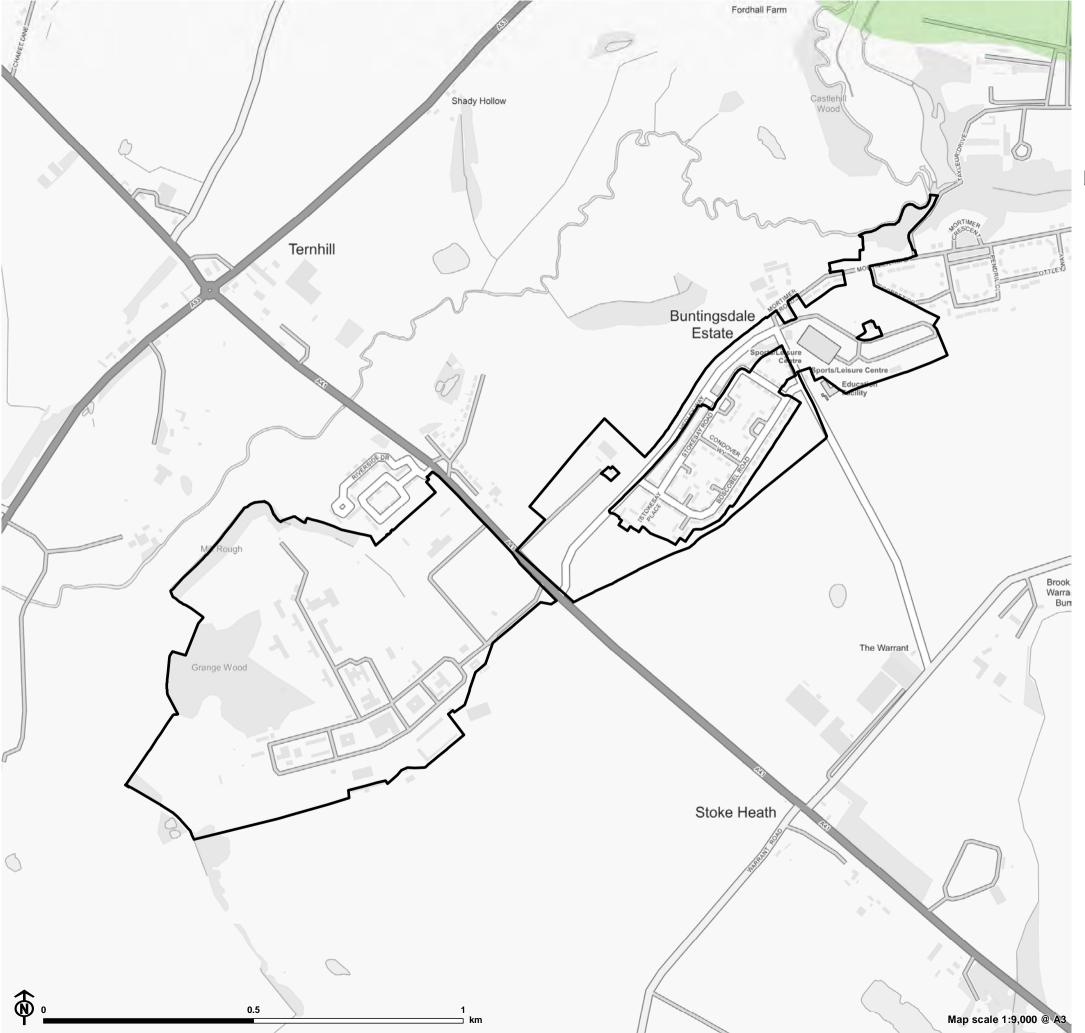
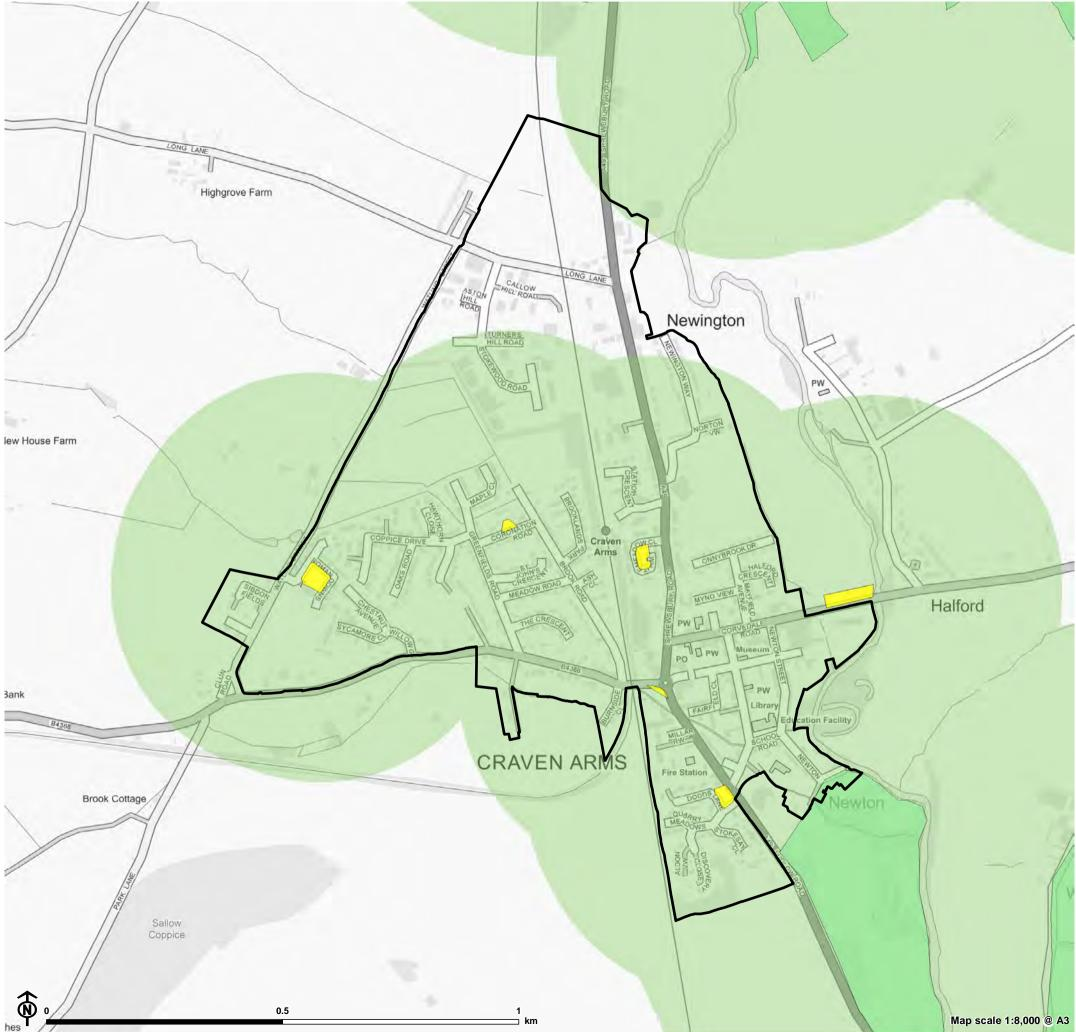




Figure 3.8: Local Open Space Access in Craven Arms





Settlement Open space typology

400m access buffer

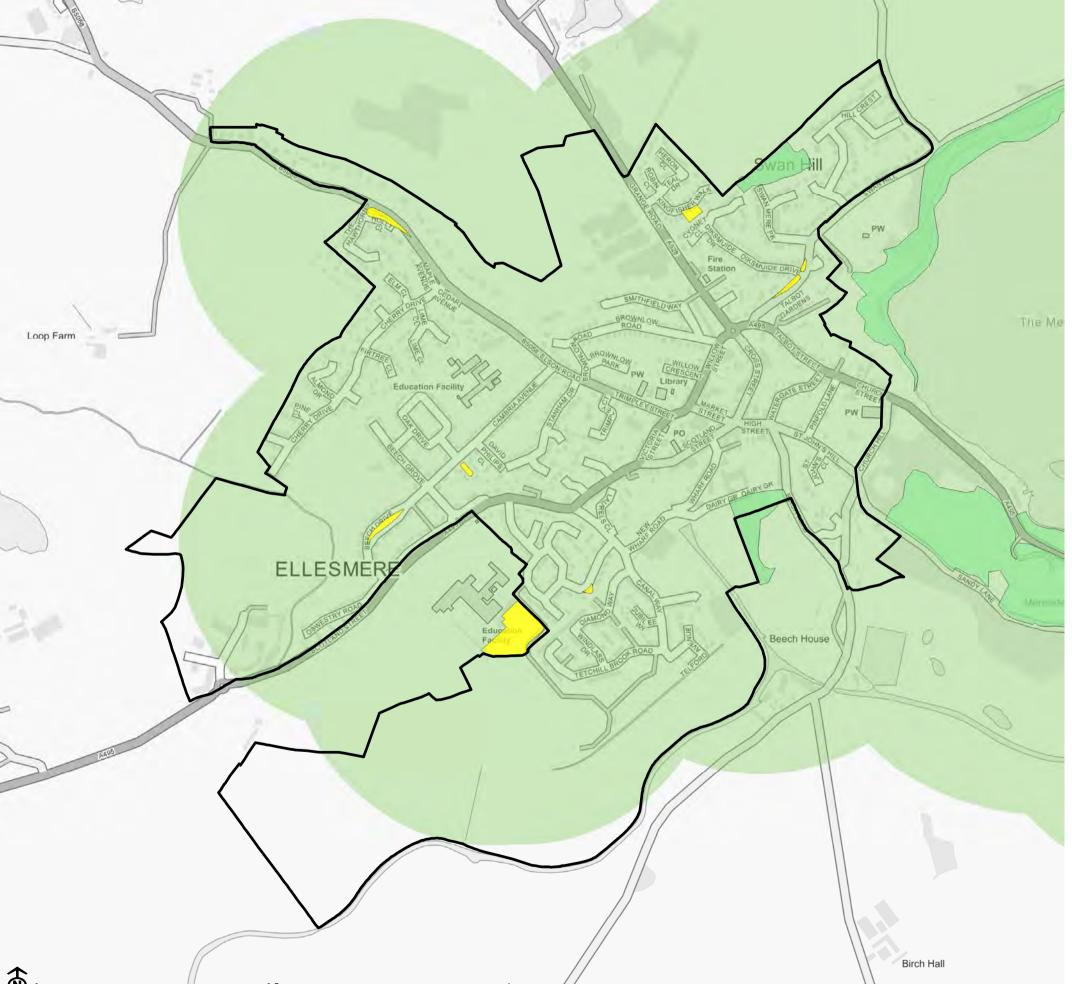


Figure 3.9: Local Open Space Access in Ellesmere

Natural and Semi Natural Green Space

Amenity Green Space

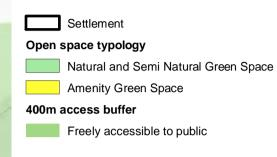
Freely accessible to public



Map scale 1:8,000 @ A3



Figure 3.10: Local Open Space Access in Highley



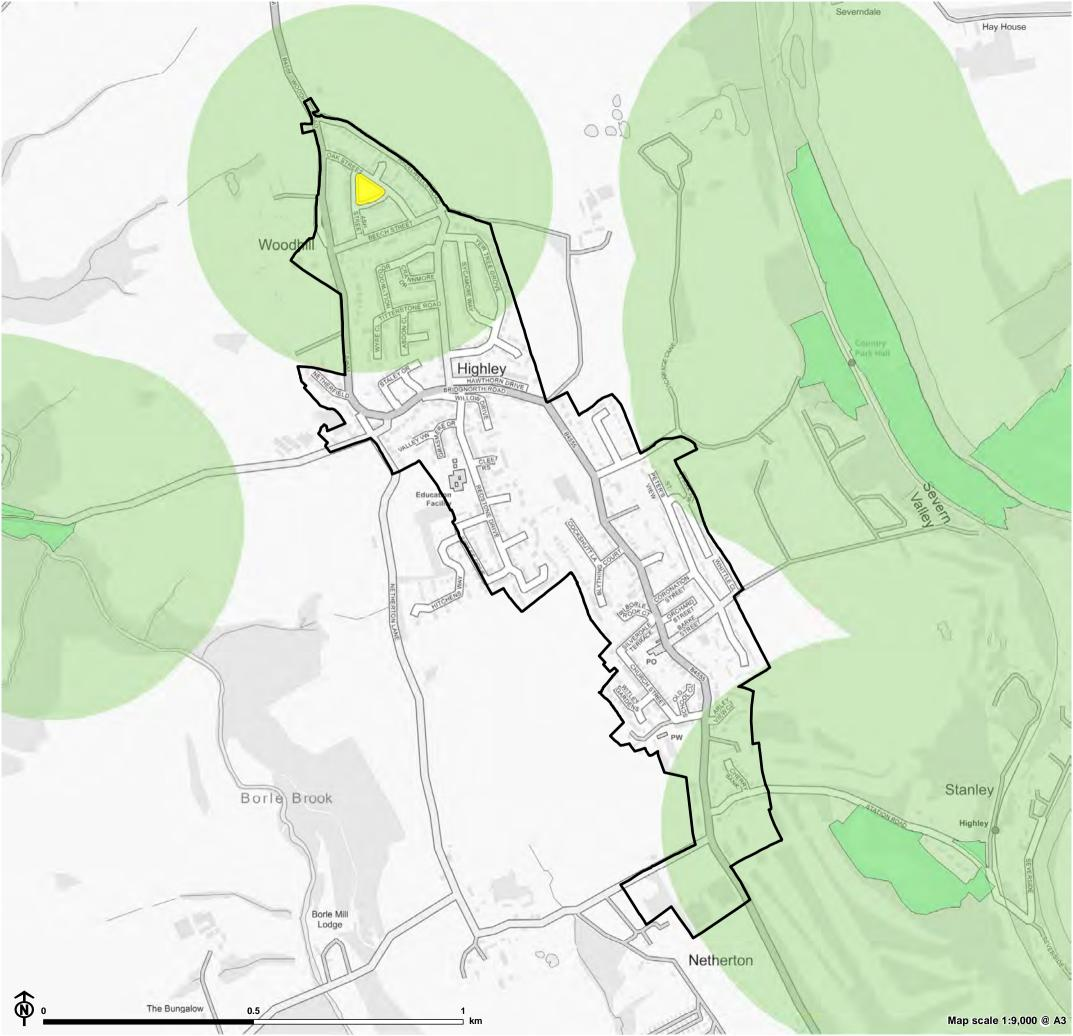
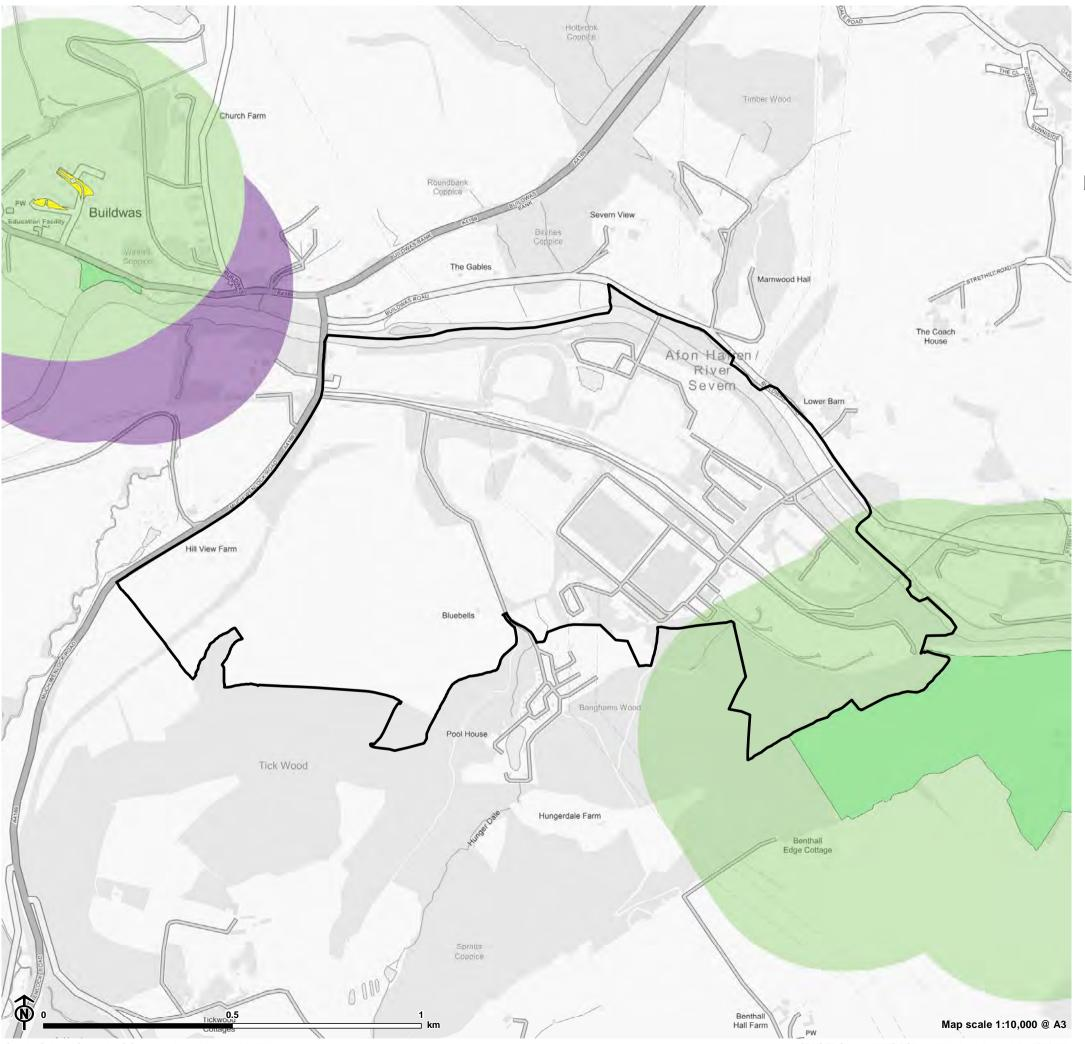




Figure 3.11: Local Open Space Access in Ironbridge Power Station

Settlement Open space typology Natural and Semi Natural Green Space Amenity Green Space 400m access buffer Freely accessible to public Unknown



Settlement

Unknown

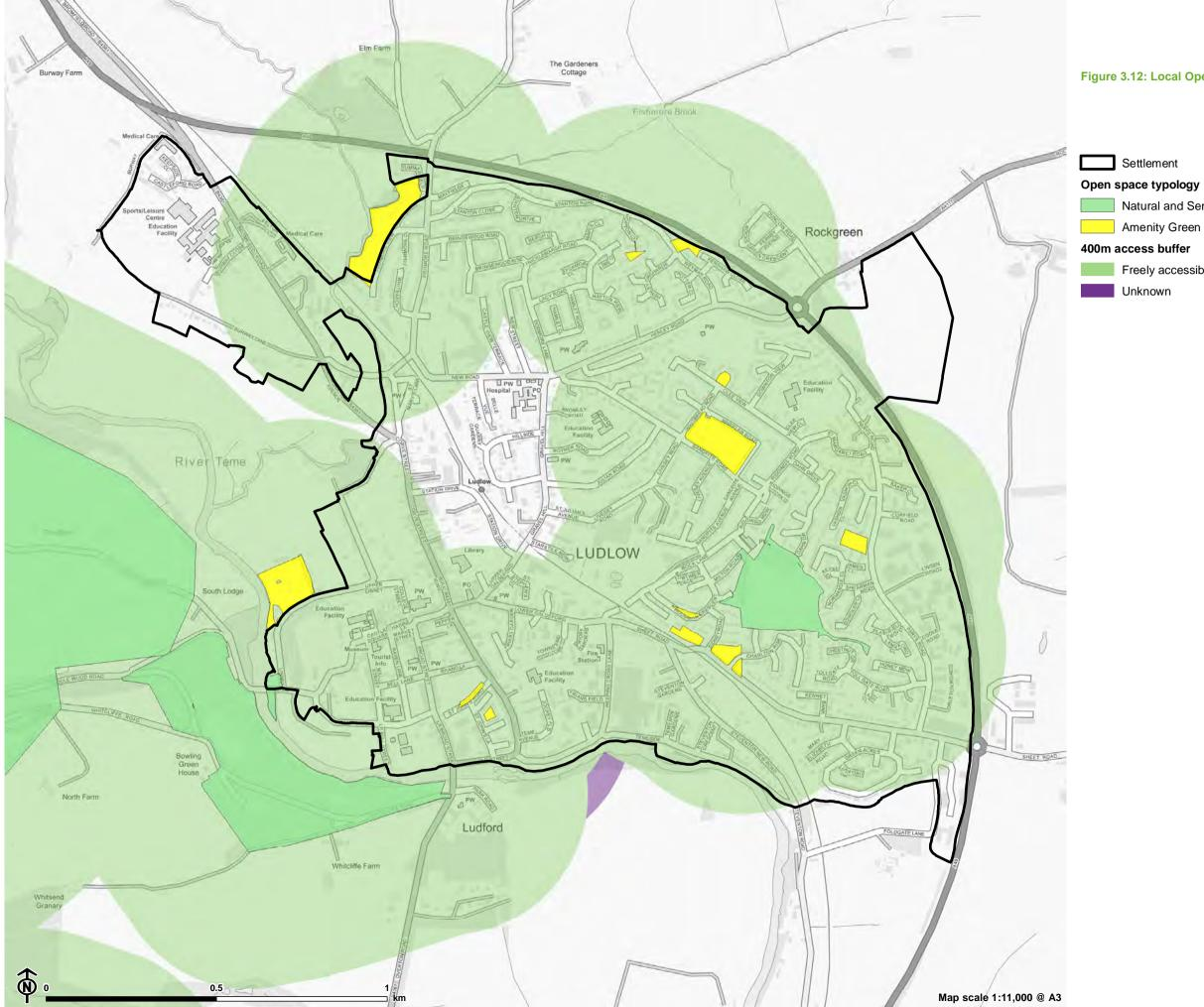


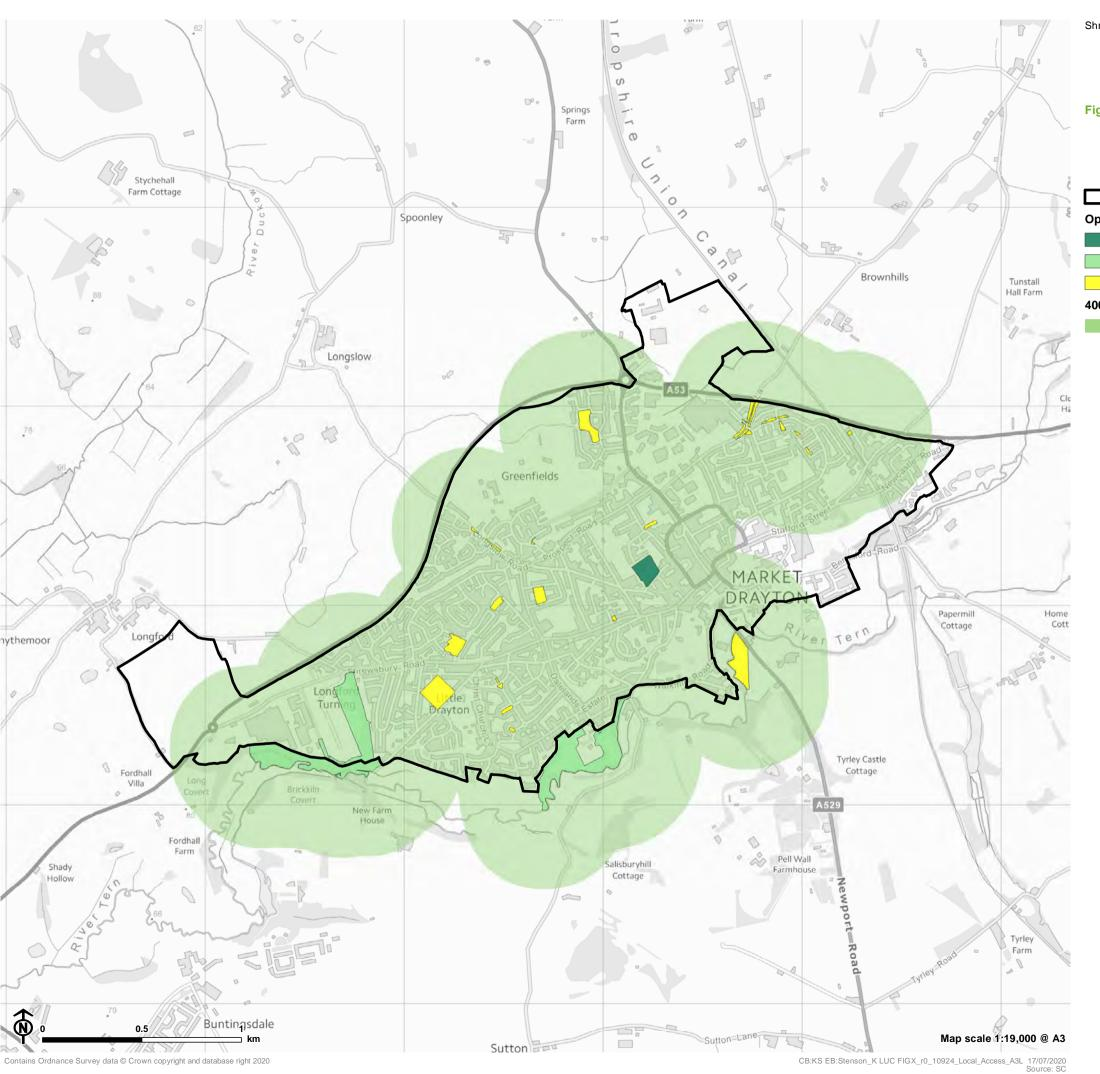
Figure 3.12: Local Open Space Access in Ludlow

Natural and Semi Natural Green Space

Amenity Green Space

Freely accessible to public





Shropshire Green Infrastructure Strategy



Figure 3.13: Local Open Space Access in Market Drayton

Settlement Open space typology Parks and Gardens Natural and Semi Natural Green Space Amenity Green Space 400m access buffer Freely accessible to public

Shropshire Green Infrastructure Strategy



Figure 3.14: Local Open Space Access in Much Wenlock

Settlement

Open space typology

Natural and Semi Natural Green Space

Amenity Green Space

400m access buffer

Freely accessible to public

Unknown

Settlement

Parks and Gardens

Amenity Green Space

No public access

Unknown

Freely accessible to public



Figure 3.15: Local Open Space Access in Oswestry

Natural and Semi Natural Green Space

Freely accessible to public: opening hours

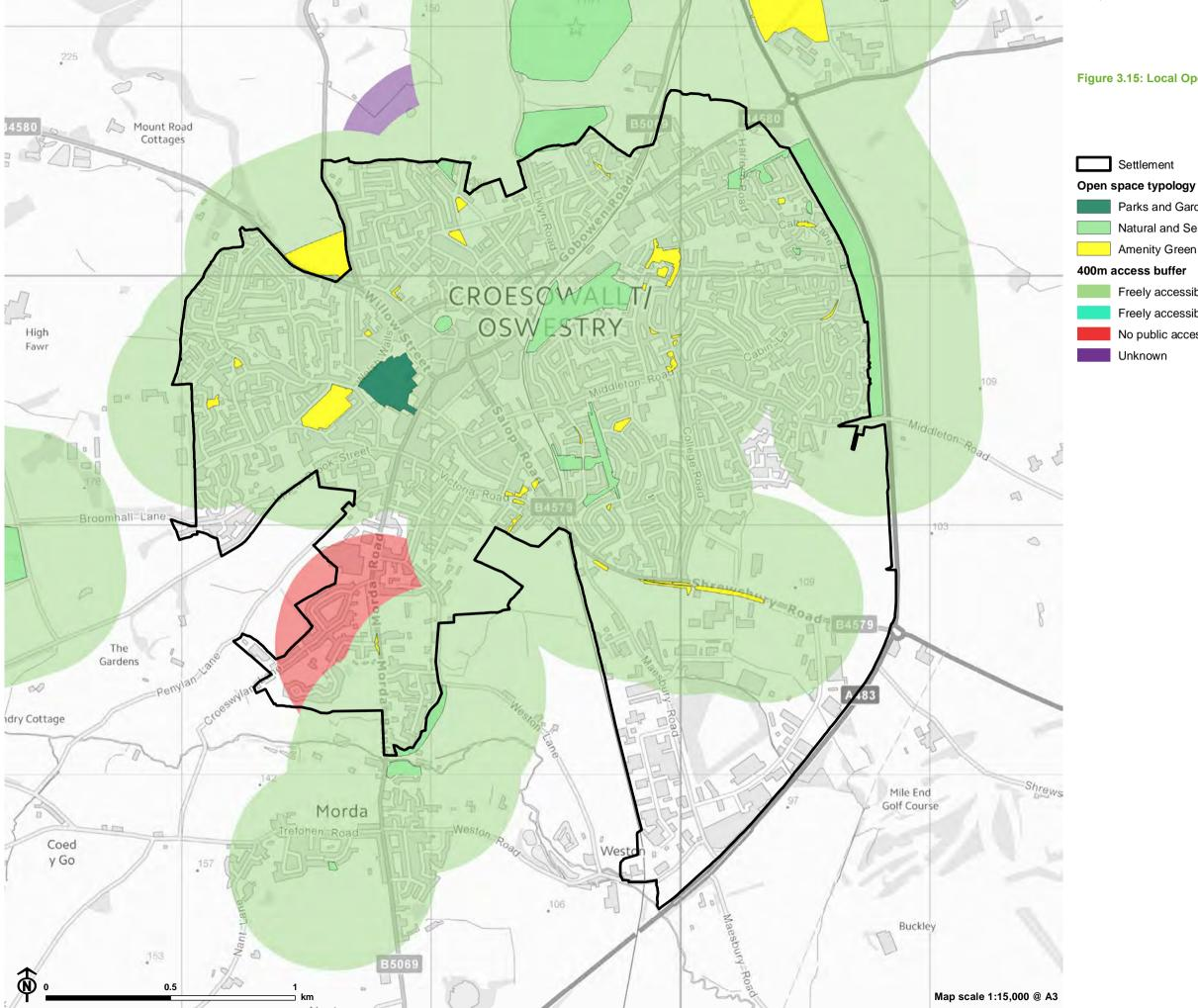




Figure 3.16: Local Open Space Access in RAF Cosford

Settlement
Open space typology

Natural and Semi Natural Green Space
Amenity Green Space
400m access buffer
Freely accessible to public

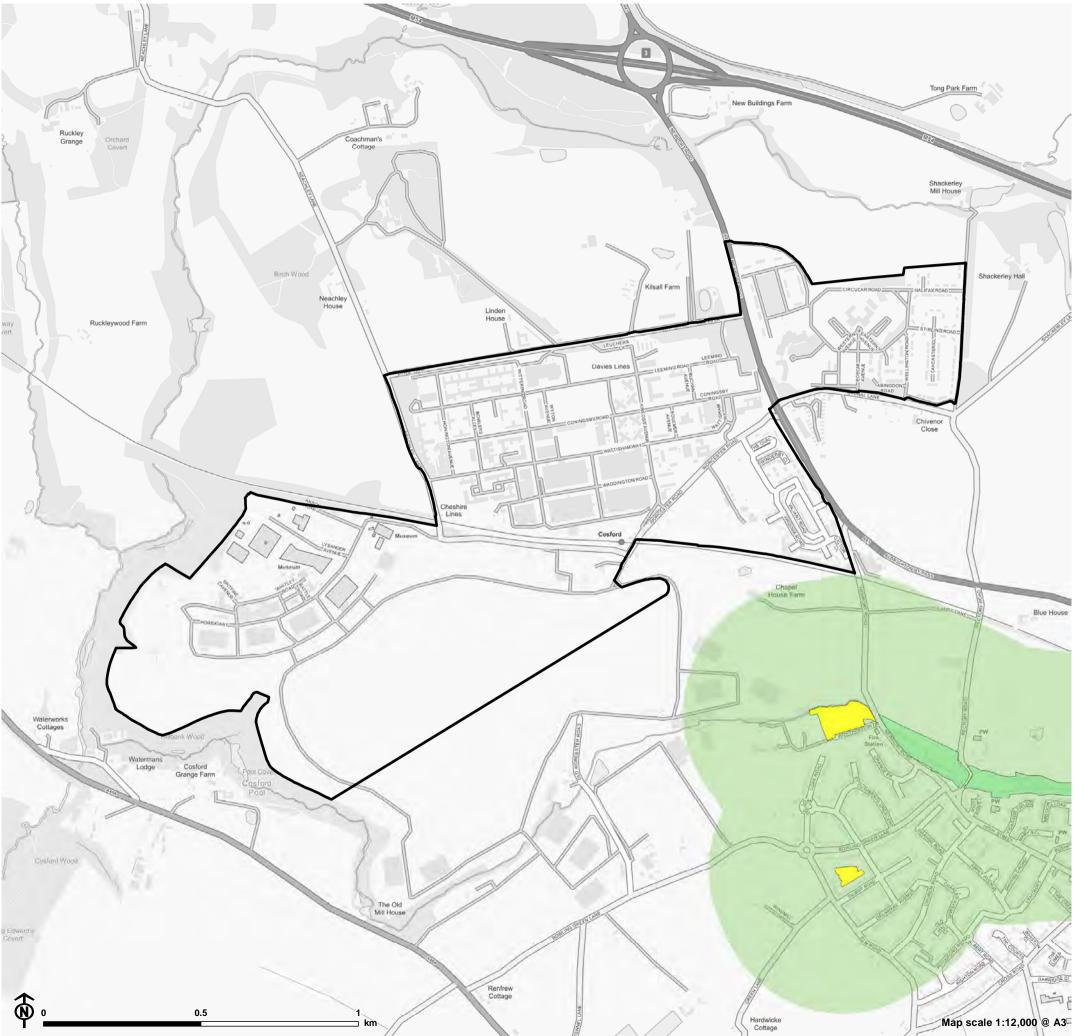

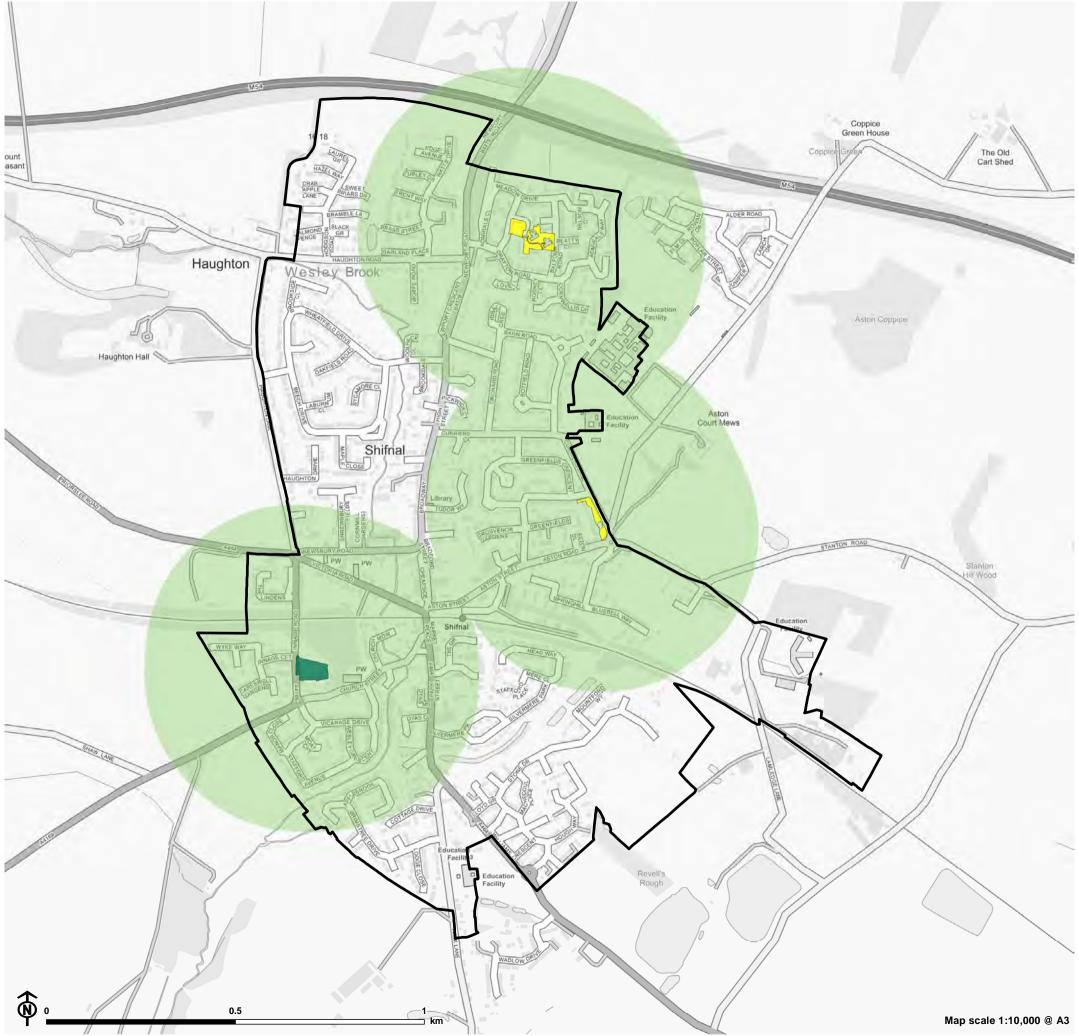
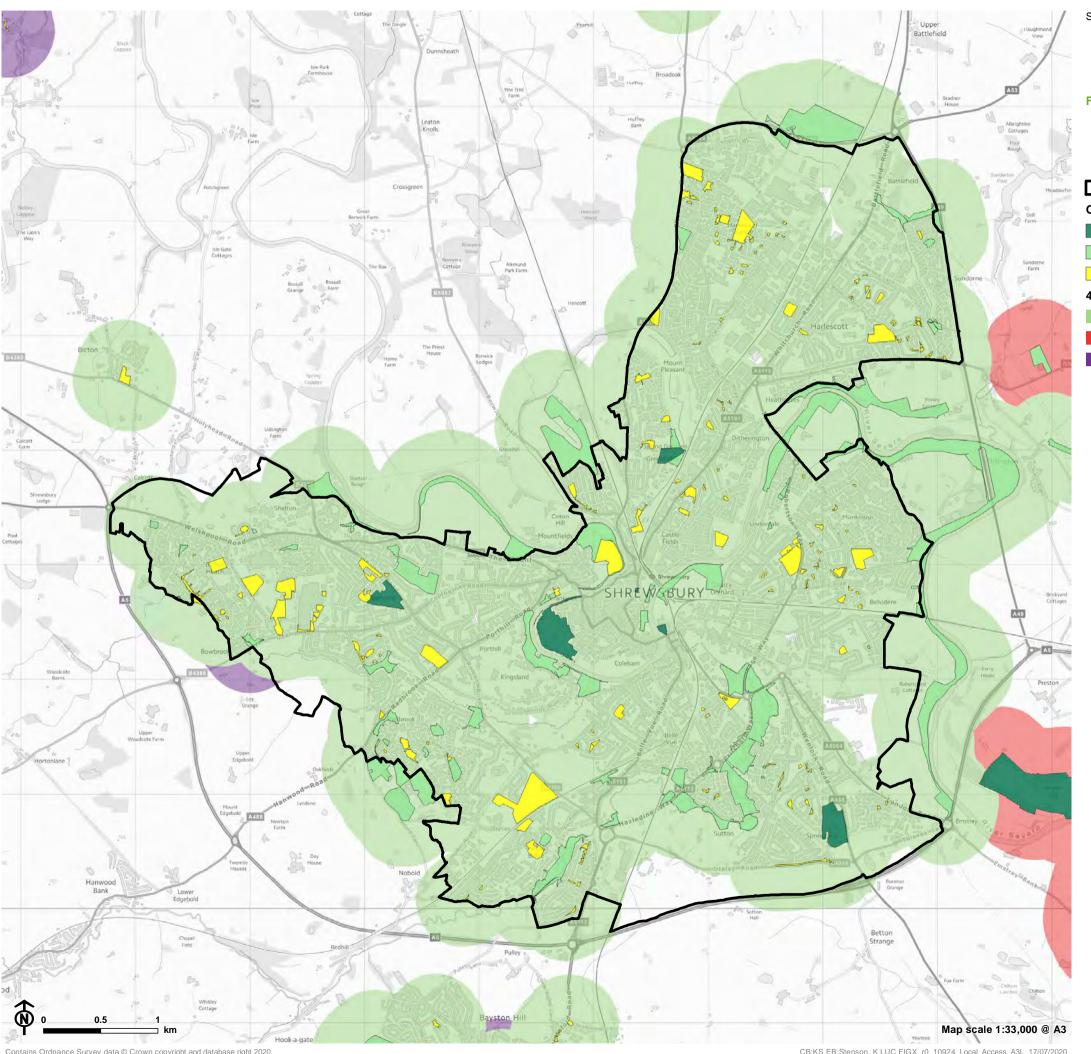




Figure 3.17: Local Open Space Access in Shifnal







Shropshire Green Infrastructure Strategy



Figure 3.18: Local Open Space Access in Shrewsbury

Settlement Open space typology Parks and Gardens Natural and Semi Natural Green Space Amenity Green Space 400m access buffer Freely accessible to public No public access Unknown