
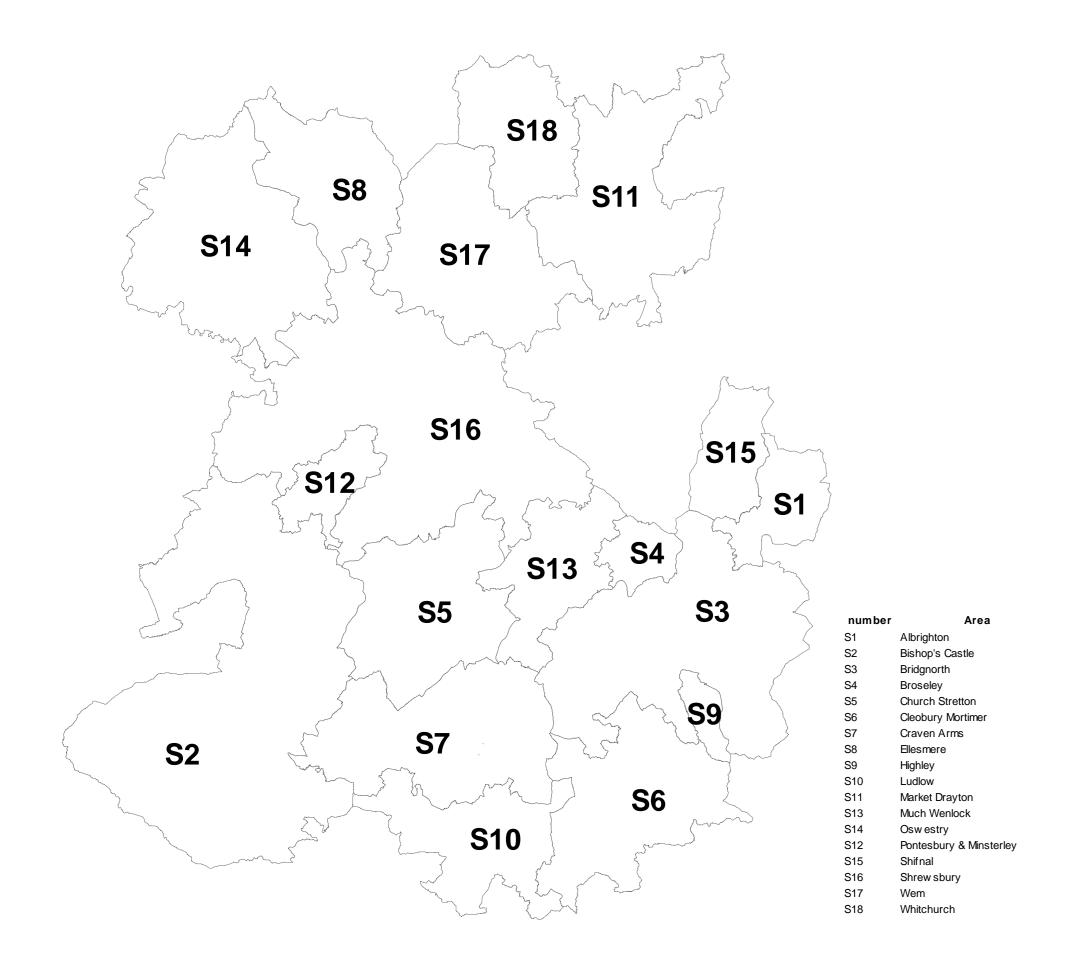
S1 Albrighton Place Plan Area

Insets for Albrighton Place Plan Area



Albrighton

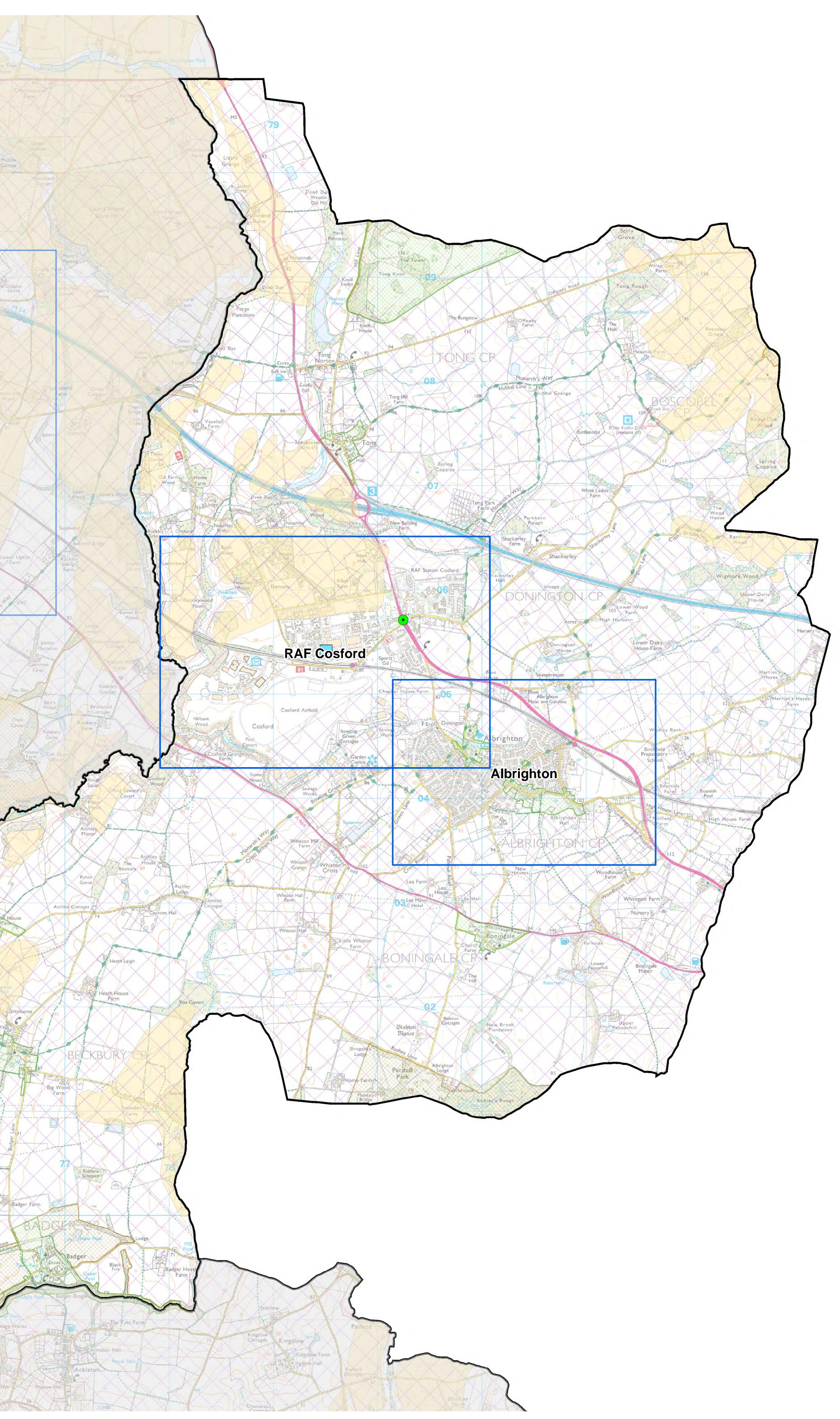
see S21 RAF Cosford



© Crown copyright 2020 OS 100049049



SHROPSHIRE COUNCIL LOCAL PLAN 2016-38 POLICIES MAP Shifnal Havenhills know





KEY

Local Plan 2016-38

Strategic Settlements
Strategic Site
Local Plan Housing Allocation
Local Plan Employment Allocation
Local Plan Mixed Allocation
Future Direction of Growth
Protected Employment Land
 Proposed North West Relief Road
 Canal Line
Safeguarded Land
Development Boundary
Town Centres
 Primary Shopping Area
Place Plan Area
Inset
Broad Location for Sports Facility

Hierarchy of Settlements



Saved SAMDev



Saved SAMDev Employment Allocation

- Saved SAMDev Housing Allocation
- Saved SAMDev Mixed Allocations



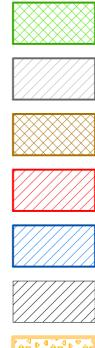
Saved SAMDev Sustainable Urban Extensions



Saved Mineral Sites

Key Area of Change

Other Information



Conservation Areas

Registered Battlefields

Registered Parks and Gardens

Scheduled Monuments

World Heritage Sites

Green Belt

Ramsar Sites

Special Areas of Conservation

Sites of Special Scientific Interest

Shropshire Hills Area of Outstanding Natural Beauty

