## Shropshire Council Adopted Policies Map 2015

#### S3 Bridgnorth Place Plan Area Key

★ Community Cluster

Community Hub

Inse

SS

Scheduled Ancient Monument

AON

Registered Parks

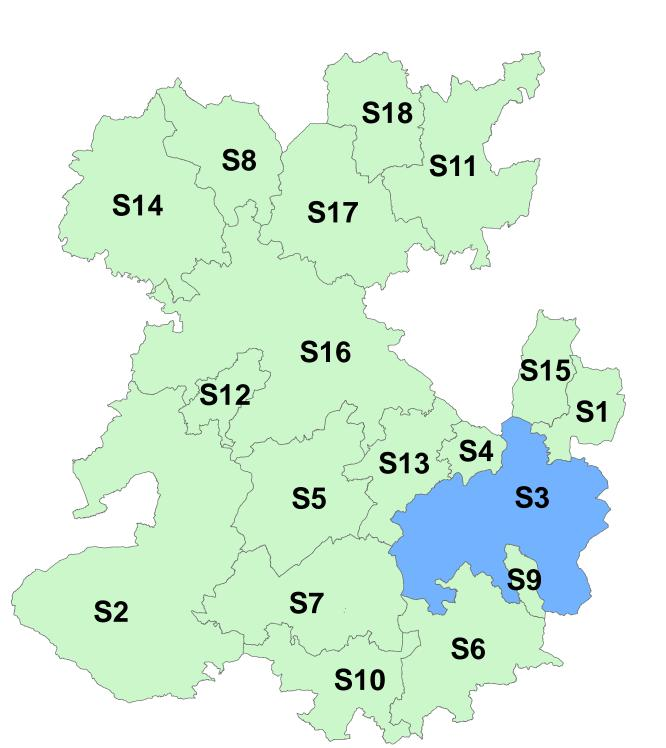
Mineral Safeguarding Area

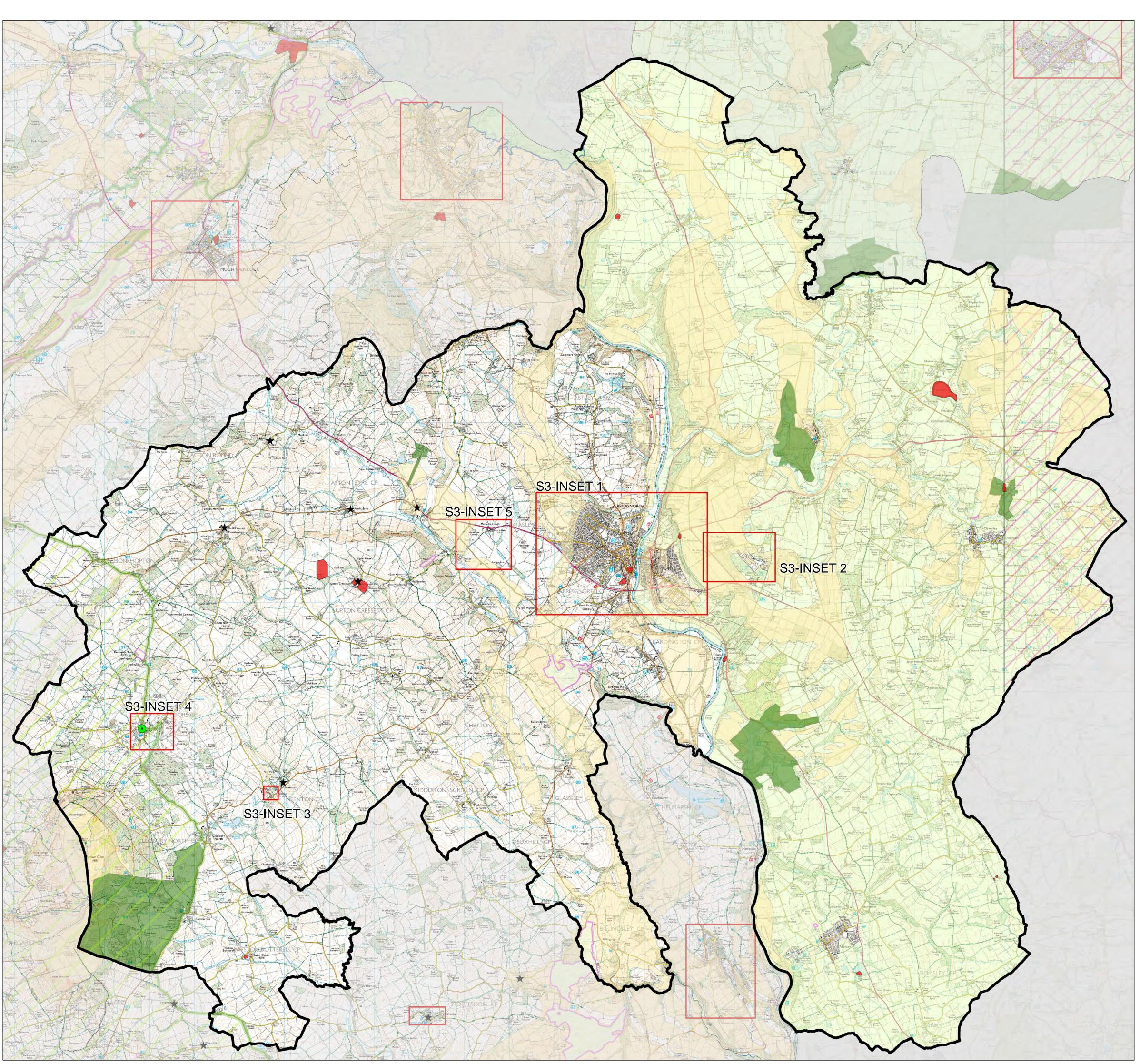
Petroleum Exploration & Development Licence Area

Greenbelt Adopted July 2006

© Crown copyright 2015 OS 100049049







## Shropshire Council Adopted Policies Map 2015

#### Bridgnorth S3 INSET 1

# Key Hou

Housing

Employment Drate et al. Employment

Protected Employment Area
Primary Shopping Area

Town Centre

Scheduled Ancient Monument

Development Boundary

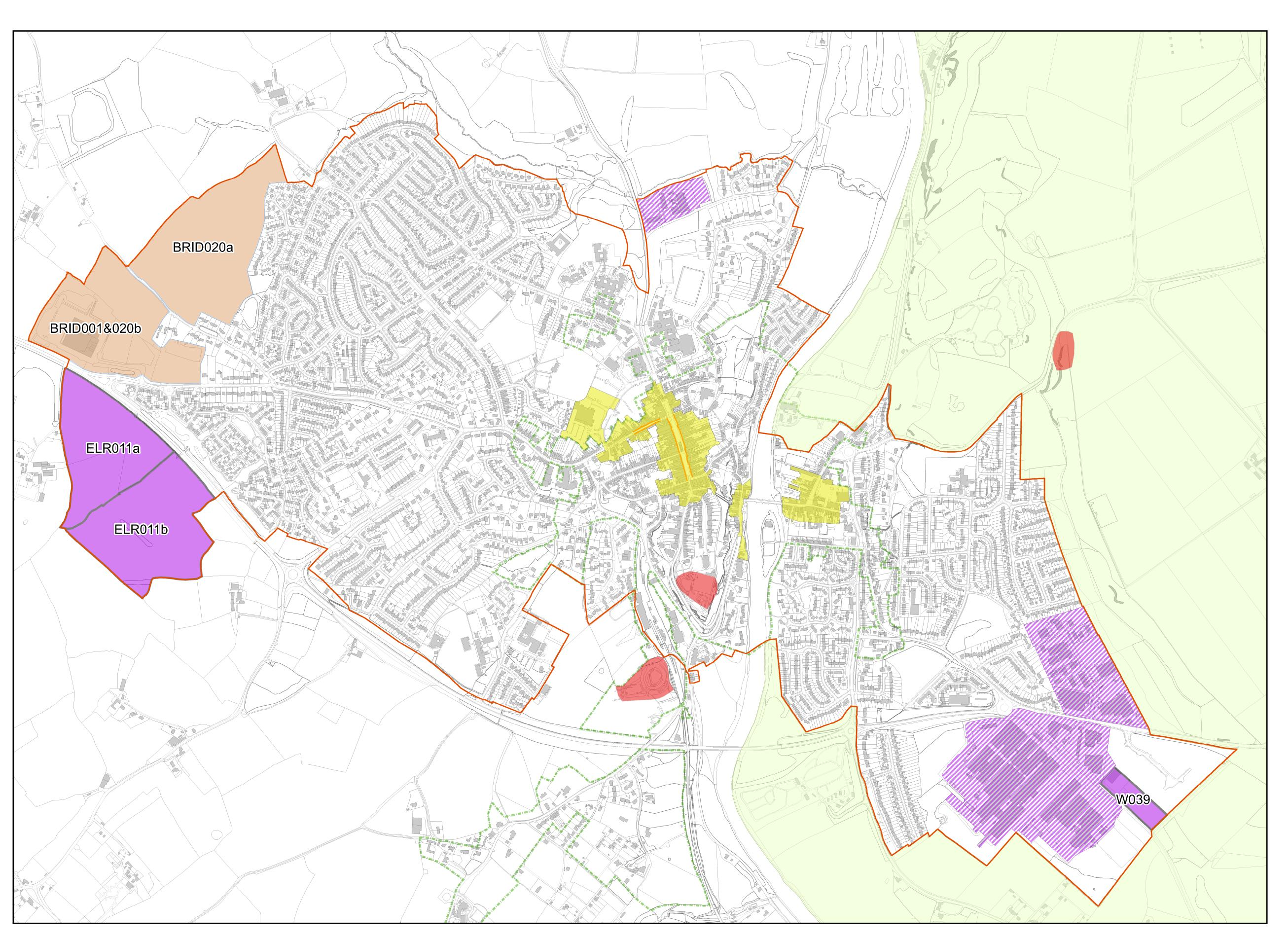
Registered Parks

Greenbelt Adopted July 2006

Conservation Area

© Crown copyright 2015 OS 100049049





## Shropshire Council Adopted Policies Map 2015

#### Bridgnorth Place Plan Area S3 INSETS 2, 3, 4, 5

### Key

Housing

Conservation Area

Protected Employment Area

Development Boundary

Mineral Site Extension

Frieting Minaral Cita

Existing Mineral Site

AONB

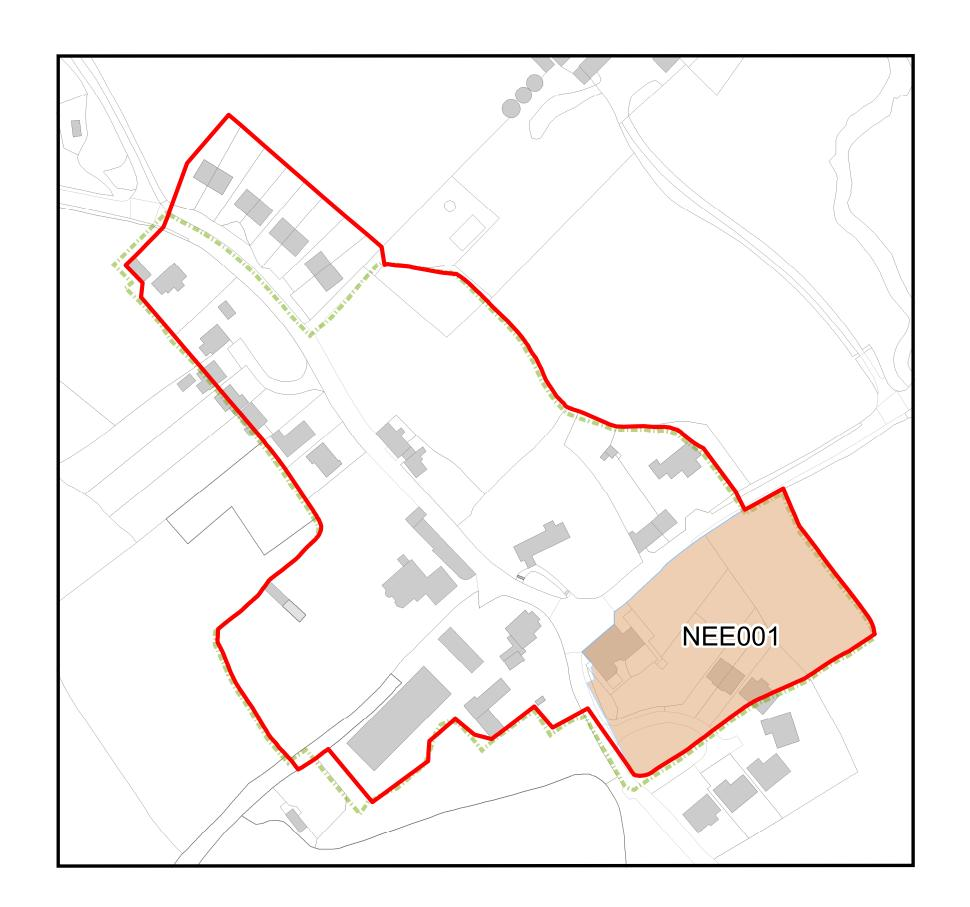
© Crown copyright 2015 OS 100049049



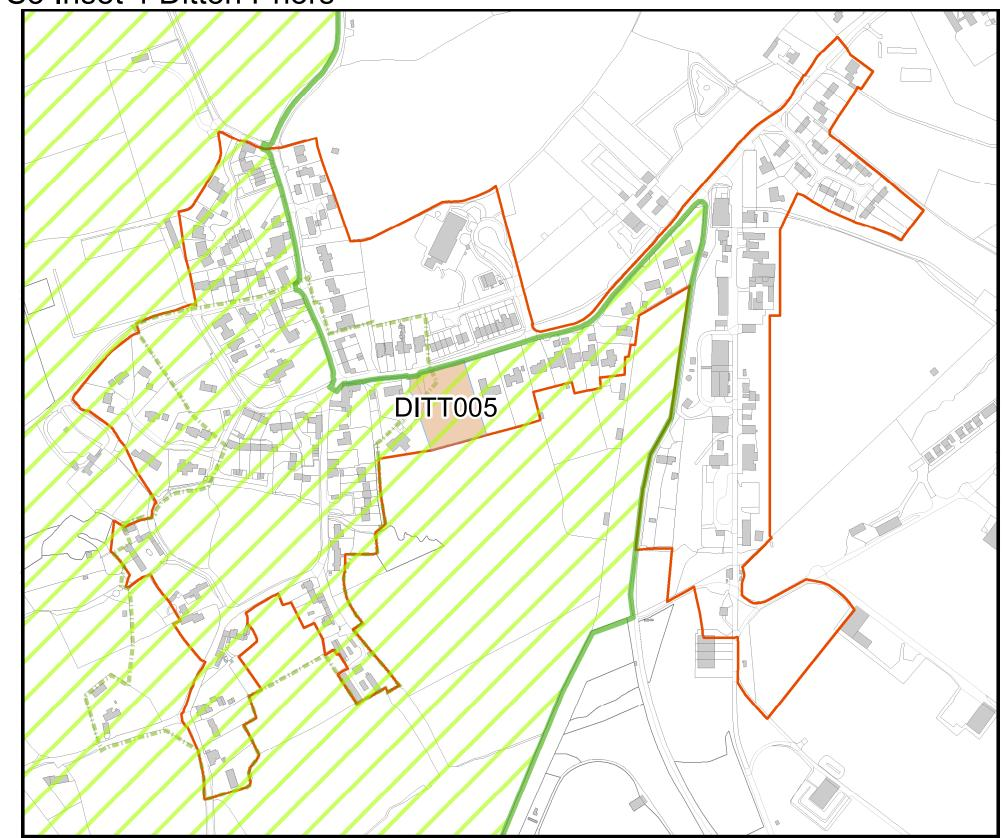
#### S3 Inset 2 The Hobbins & Stanmore Industrial Estate



#### S3 Inset 3 Neenton



S3 Inset 4 Ditton Priors



#### S3 Inset 5 Morville Minerals

